

Voter Registration Centers		
VRC Code	Name	Total
24018	Prince Wallace Estate Hall	690
24019	Division 16 long Camp Office	2,235
24020	Division 6 Front Office	871
24021	Monclay Palava Hut	931
24026	Duside Village Office	1,984
24030	Division 9 Old Camp School	1,204
24031	Brow ne Tow n Palava Hut	739
24033	Division 11 Office	960
24034	Garmaymu Tow n Palava Hut	624
24036	Mambah Civil Comp. Palava Hut	1,110
24050	Zeor Palava Hut	848
24059	Joezohn Palava Hut	525
24070	Foe-day Town School	989
24102	Lloydsville Public School	150
24103	Scheiffelin Commissioner's Office	1,113
24104	J.P. Mitchell School	1,454
24105	Dw azon Public School	2,946
24106	Rock Institute School	2,499
24107	Kpakpacon Palava Hut	359
24108	Marshall City Hall	667
24109	Henry Town Palava Hut	489
24132	Zeew orh Palava Hut	1,031
Total	Registrants (After Exhibition):	24,418

Voter registration centers have been assigned to electoral districts. Therefore, a person is assigned to the same electoral district of the center where he or she registered.

The final roll of registrants (after the Exhibition Exercise) is displayed. The provisional roll was utilized during the the delineation exercise.

2011 National Voter Registration Exercise- National Elections Commissions

2009-2010 Administrative Boundary & Locality Revalidation Project - Inter-Agency Taskforce on Delimitation (IATD: MIA, MLME, NEC, LISGIS) 2007 National Geographic Planning - Liberia Institute of Statistics & Geo-Information Services (LISGIS)

2006-2007 Boundary Harmonization Exercise - Special Joint Stakeholders Collaborative Committee (SJSCC)

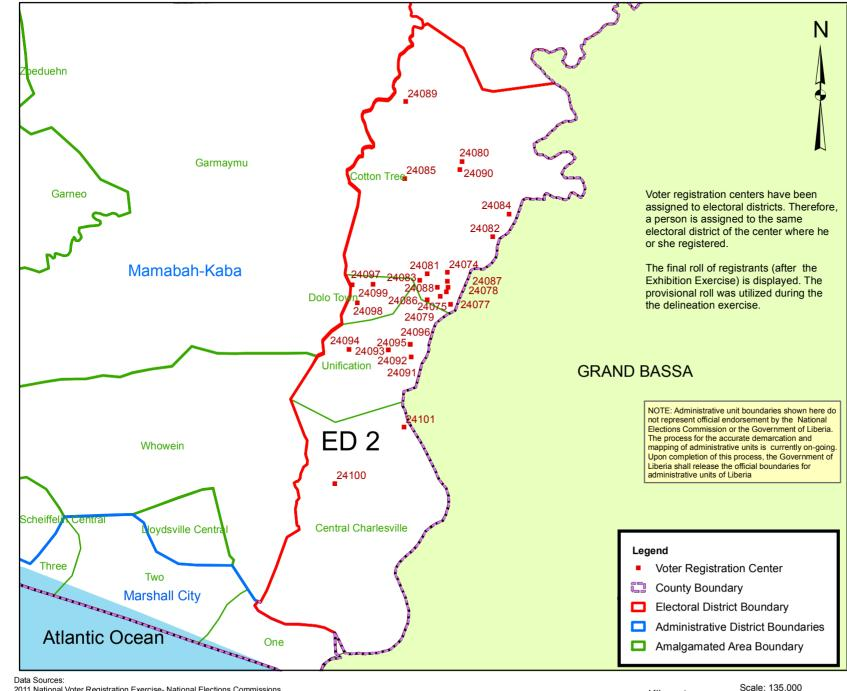


Scale: 200,000

Map Projection: UTM Zone 29N
Datum: WGS 84
Unit: Meter



Prepared & Printed By:
National Elections Commission M 32
Production Date: 29 July 2011



Voter Registration Centers			
VRC Code	Name	Total	
24074	Cotton Tree Community School	1,774	
24075	Hydro Community School	275	
24077	Bethel World Outreach Church	553	
24078	Divison 45 Offshore	1,650	
24079	Divison 45 Dennisville Pal. Hut	1,012	
24080	Divison 44 Walker School	1,378	
24081	Central Cotton Tree Gas Station	1,131	
24082	Barclay's Farm School	986	
24083	Harbel Multilateral Comm. Sch.	1,137	
24084	Poinea Palava Hut	114	
24085	Divison 44 Pinco Camp Pal. Hut	357	
24086	Harbel Garden School	1,373	
24087	Harbel Grove Palava hut	1,145	
24088	Harbel Field House	815	
24089	Division 42 Suger Hill office	435	
24090	Cotton Tree Palava Hut	1,203	
24091	RIATerminal	601	
24092	R.S. Caulfield School	980	
24093	Children Hope Community Sch.	1,635	
24094	Joe Blow Town Palava Hut	648	
24095	Clipper Camp1	627	
24096	Clipper Camp 2	1,178	
24097	Dolo Town Community School	1,612	
24098	Moth. of Jesus Christ Cath. Sch.	2,174	
24099	Peter Town Jr. High School	733	
24100	Charles ville Public School	716	
24101	Exchem Compound	333	
Tota	26,575		

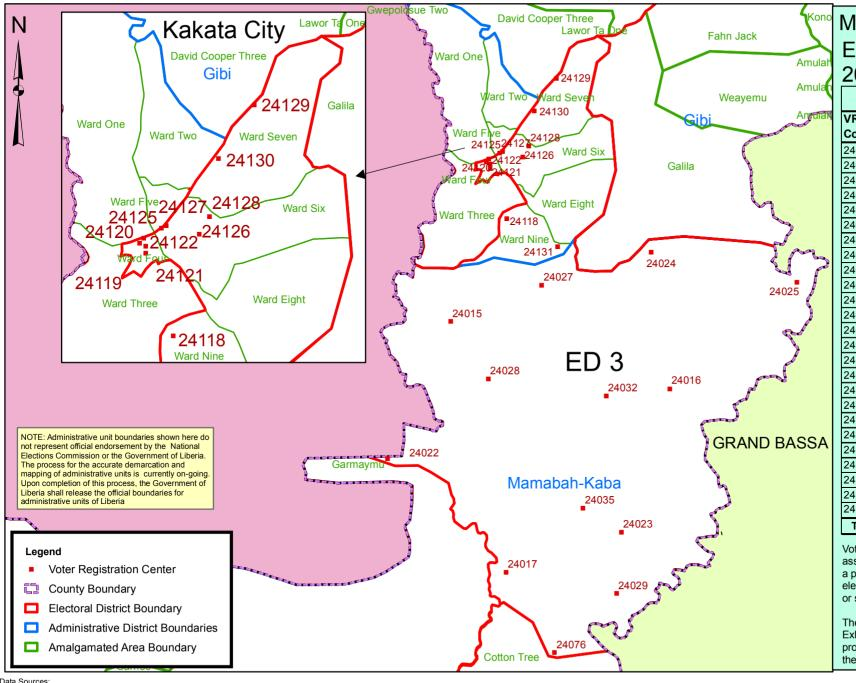
2011 National Voter Registration Exercise- National Elections Commissions

2009-2010 Administrative Boundary & Locality Revalidation Project - Inter-Agency Taskforce on Delimitation (IATD: MIA, MLME, NEC, LISGIS) 2007 National Geographic Planning - Liberia Institute of Statistics & Geo-Information Services (LISGIS) 2006-2007 Boundary Harmonization Exercise - Special Joint Stakeholders Collaborative Committee (SJSCC)

■ Kilometers

Scale: 135,000 Map Projection: UTM Zone 29N Datum: WGS 84 Unit: Meter





Voter Registration Centers			
VRC Code	Name	Total	
24015	Division 25 Office	193	
24016	Divison 29 Camp 2 Office	801	
24017	Division 36 Office	551	
24022	Division 14 Camp 3 Office	790	
24023	Division 38 Old Camp office	1,293	
24024	Division 31 Camp 3 Office	1,184	
24025	Division 33 Office	357	
24027	Division 26 Office	812	
24028	Division 24 Camp 2 School	459	
24029	Division 40 Camp 1 Office	1,552	
24032	Divison 28 office	1,122	
24035	Division 37 Office	737	
24076	Divison 43 School	1,174	
24118	Bright Farm School	309	
24119	Evening Star Baptist Church	1,622	
24120	Federation of Transport Union	1,024	
24121	Brich-McNutt school	864	
24122	E.J. Yancy School	1,310	
24125	St. Augustine School	2,646	
24126	Dominique Hena School	1,451	
24127	Asaru Isamic School	1,231	
24128	Mission for Today School	1,023	
24129	Gborfela Public School	286	
24130	Madina Community School	449	
24131	26 Gate Community School	536	
Total	Registrants (After Exhibition):	23,776	

Voter registration centers have been assigned to electoral districts. Therefore, a person is assigned to the same electoral district of the center where he or she registered.

The final roll of registrants (after the Exhibition Exercise) is displayed. The provisional roll was utilized during the the delineation exercise.

Data Sources

2011 National Voter Registration Exercise- National Elections Commissions

2009-2010 Administrative Boundary & Locality Revalidation Project - Inter-Agency Taskforce on Delimitation (IATD: MIA, MLME, NEC, LISGIS) 2007 National Geographic Planning - LIberia Institute of Statistics & Geo-Information Services (LISGIS)

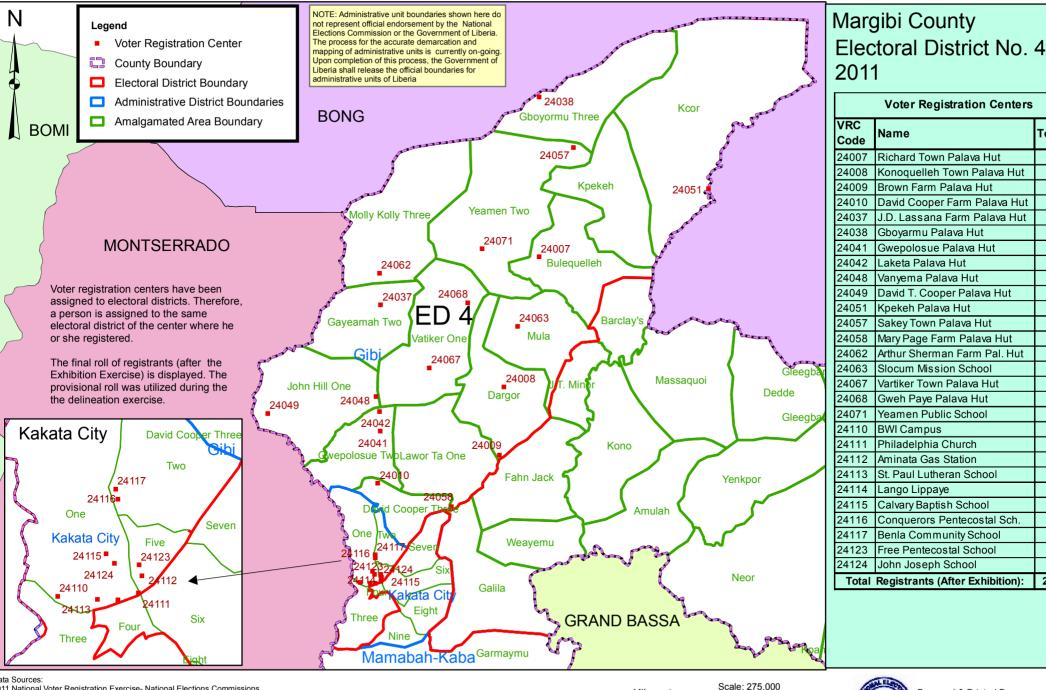
2006-2007 Boundary Harmonization Exercise - Special Joint Stakeholders Collaborative Committee (SJSCC)

Kilometers 0 1 2 4

Scale: 165,000 Map Projection: UTM Zone 29N Datum: WGS 84 Unit: Meter



Prepared & Printed By:
National Elections Commission M 34
Production Date: 29 July 2011



■ Kilometers

8

2

Map Projection: UTM Zone 29N

Datum: WGS 84

Unit: Meter

Prepared & Printed By: National Elections Commission M 35 Production Date: 29 July 2011

Total

540

421

846

422

351

866

1.514

377

514

593

489

381

774

583

363

182

369

2.152

1.636

2.418

1.934

1,399

834

939

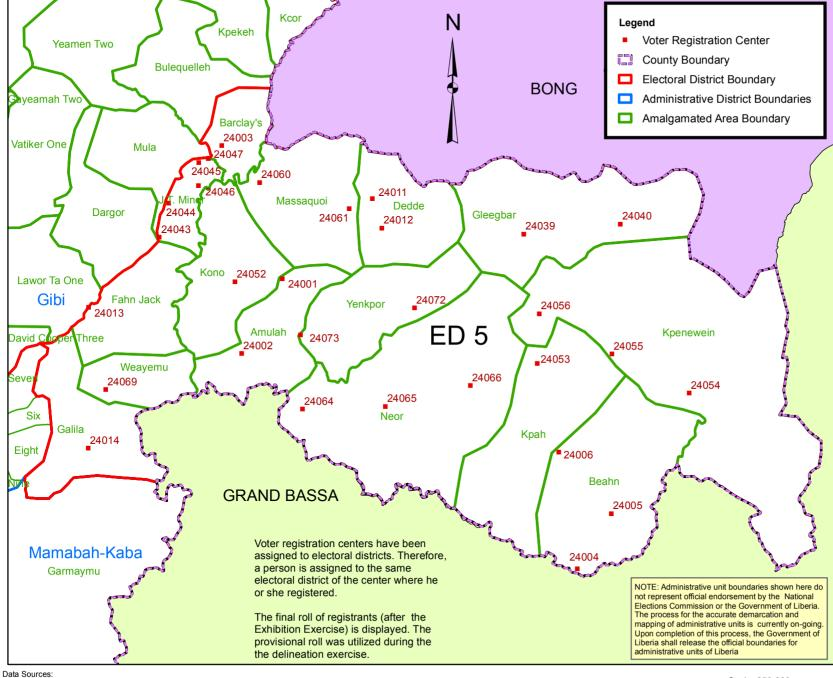
489

962

955

24.326

1 023



Voter Registration Centers				
VRC Code	Name	Total		
24001	Bondo Barwo School	630		
24002	Yarnwullie Public School	1,179		
24003	Barclay's Farm Sch. of Christ	2,630		
24004	Nuah Town Palava Hut	263		
24005	Behn Gbowron Town Pal. Hut	484		
24006	Lakar Town Palava Hut	215		
24011	Baypolu Public School	1,463		
24012	S. R. C. Camp III Public School	536		
24013	Cinta Public School	896		
24014	Vayema Palava Hut	344		
24039	Gleegbar Town Public School	600		
24040	Gao Town Public School	418		
24043	Konola Mission School	716		
24044	Jennita Palava Hut	943		
24045	Laynala Palava Hut	781		
24046	Bolorla Palava Hut	518		
24047	Weala Palava Hut	1,933		
24052	Kono Town Palava Hut	445		
24053	Gbarjor Kor Palava Hut	448		
24054	Gbolin Boe-Dian Public School	311		
24055	Poye's Town Palava Hut	402		
24056	Worhn Public School	1,330		
24060	Massaquoi Public school	1,212		
24061	S.R.C. Camp I Palava Hut	1,073		
24064	Fahn Tika Palava Hut	347		
24065	Gbudu Town Palava Hut	472		
24066	Zeo Town Palava Hut	380		
24069	Wolaila Public School	463		
24072	Peter Town School	942		
24073	Lonfay Palava Hut	435		
Total	Registrants (After Exhibition):	22,809		

2011 National Voter Registration Exercise- National Elections Commissions

2009-2010 Administrative Boundary & Locality Revalidation Project - Inter-Agency Taskforce on Delimitation (IATD: MIA, MLME, NEC, LISGIS) 2007 National Geographic Planning - Liberia Institute of Statistics & Geo-Information Services (LISGIS)

2006-2007 Boundary Harmonization Exercise - Special Joint Stakeholders Collaborative Committee (SJSCC)



Scale: 250,000 Map Projection: UTM Zone 29N Datum: WGS 84

Unit: Meter

