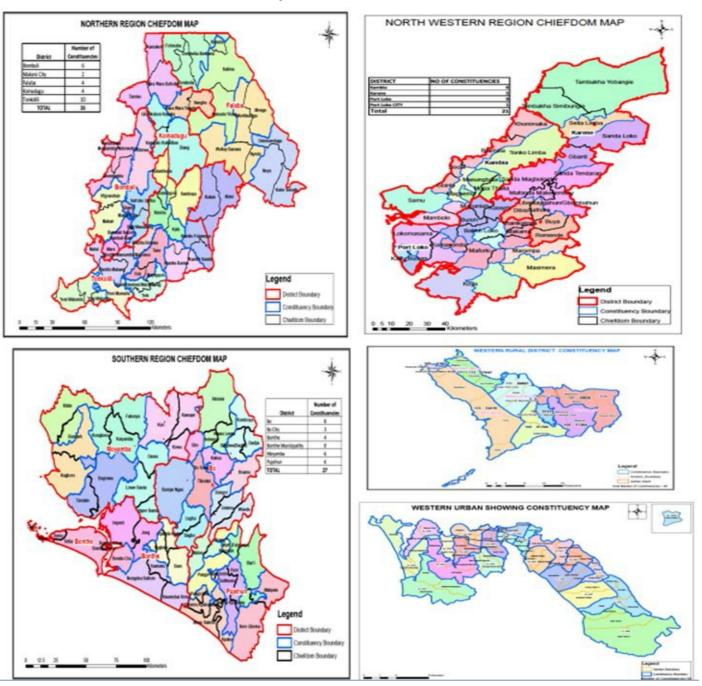


NATIONAL ELECTORAL COMMISSION



Republic of Sierra Leone



Constituency Boundary Delimitation Report

Volume 2

August, 2017



Foreword

The National Electoral Commission (NEC) is submitting this report on the delimitation of constituency and ward boundaries in adherence to its constitutional mandate to delimit electoral constituency and ward boundaries, to be done "not less than five years and not more than seven years"; and complying with the timeline as stipulated in the NEC Electoral Calendar (2015-2019).

The report is subject to Parliamentary approval, as enshrined in the 1991 Constitution of Sierra Leone (Act No 6 of 1991); which inter alia states delimitation of electoral boundaries to be done by NEC, while Section 38 (1) empowers the Commission to divide the country into constituencies for the purpose of electing Members of Parliament (MPs) using Single Member First- Past –the Post (FPTP) system. The Local Government Act of 2004, Part 1 –preliminary, assigns the task of drawing wards to NEC; while the Public Elections Act, 2012 (Section 14, sub-sections 1 &2) forms the legal basis for the allocation of council seats and delimitation of wards in Sierra Leone.

The Commission appreciates the level of technical assistance, collaboration and cooperation it received from Statistics Sierra Leone (SSL), the Boundary Delimitation Technical Committee (BDTC), the Boundary Delimitation Monitoring Committee (BDMC), donor partners, line Ministries, Departments and Agencies and other key actors in the boundary delimitation exercise.

The hiring of a Consultant, Dr Lisa Handley, an internationally renowned Boundary delimitation expert, added credence and credibility to the process as she provided professional advice which assisted in maintaining international standards and best practices.

NEC is equally mindful of the support it received from stakeholders, including Political Parties, Paramount Chiefs and Members of Parliament, in the sixteen electoral districts while sensitization and public consultations were being done at national and districts level on the boundary delimitation process. The discussions were frank and participatory.


In a bid to maintain standards and comply with its legal mandate the Commission ensured greater consultations with political parties, stakeholders, representatives from district councils and municipalities, whose contributions were laudable in the finalization of this report.

The conduct of the boundary delimitation nationwide exercise had its challenges. Nevertheless, consensus was reached in the final analysis in the sixteen districts where electoral boundaries delimitation, information sharing, consultations and validations were held. This exhibits the spirit of mutual consent and acceptability of a process which serves as a gateway to representativeness in the country's democratic dispensation.

The Commission is of the view that the numerous public consultations, backed with the expertise of its technical staff and staff of SSL, use of effective GIS software and database added credence to the accuracy and credibility of the Boundary Delimitation of 2016. This by extension is indicative that the boundaries produced have been well defined and mapped efficiently and accurately, taking in to consideration the valuable inputs of the stakeholders engaged in the process.

The Commission shall continue in its stride to maintain professional standards and best practices in the conduct of electoral processes leading to the conduct of credible and transparent elections.

Together, we shall remain committed to adhering to the guiding principles and constitutional mandate of the Commission for the sustainable growth, economic development, democracy and good governance.



Mohamed N'fah-Alie Conteh Chief Electoral Commissioner/Chairman and National Returning Officer National Electoral Commission

TABLE OF CONTENTS

Constituencies and their Component parts-Summary Information Pages	
Forward	i - ii
Eastern Region	
Kailahun District Excel Sheet:	
Kailahun Constituencies Map:	
Kenema District Constituencies:	4
Kenema District Excel Sheet:	5-6
Kenema District Constituency Map:	7
Kenema City Excel Sheet:	
Kenema City Constituencies Map:	9
Kono District Summary Description:	
Kono District Excel Sheet:	
Kono District Constituency Map:	12
Koidu Constituency Excel Sheet:	
Koidu City Constituency Map:	
Northern Region	
Bombali District Summary Description :	
Bombali District Excel Sheet:	
Bombali Constituency Map:	
Makeni City Constituency Map:	
Falaba District Summary Description:	
Falaba District Excel Sheet:	
Falaba District Constituency Map:	
Koinadugu District Summary Description:	
Koinadugu District Excel Sheet:	
Konadugu District Constituency Map:	
Tonkolili District Summary Description:	
Tonkolili District Excel Sheet:	
Tonkolili District Constituency Map:	
North West Region	
Kambia District Summary Description:	
Kambia District Excel Sheet:	
Kambia District Constituency Map:	
Karene District Summary Description:	
Karene District Excel Sheet:	
Karene District Constituency Map:	
Port Loko District Summary Description:	
Port Loko City Excel Sheet:	
Port Loko District Excel Sheet:	
Port Loko District Constituency Map:	
Southern Region	
Bo District Summary Description:	
Bo District Excel Sheet:	
Bo District Constituency Map:	
Bo City Excel Sheet:	
Bo City Constituency Map:	
v v 1	

Bonthe District Summary Description:	
Bonthe District Excel Sheet:	
Bonthe District Constituency Map:	
Moyamba District Summary Description:	
Moyamba District Excel Sheet:	
Moyamba District Constituency Map:	
Pujehun District Summary Description:	
Pujehun District Excel Sheet:	
Pujehun Disrict Constituency Map:	
Western Region	
Western Rural Summary Description:	
Western Rural District Excel Sheet:	
Western Rural Distirct Constituency Map:	
Western Urban Summary Description:	
Western Urban District Excel Sheet:	
Western Urban Constituency Map:	

Executive Summary

This report explains how the National Electoral Commission has reviewed and revised boundaries for constituencies and wards in Sierra Leone. It documents the application of the legal and operational frameworks on the boundary delimitation process across 16 electoral districts and 22 local council localities in Sierra Leone.

The application of the legal framework on the conduct of boundary delimitation for constituencies and wards referenced the:

- 1. The Constitution of Sierra Leone, 1991; Section 38.
- 2. The Constitutional Instrument (Amendment) No. 2 of 2008, The Wards (Boundary Delimitation) Regulations, 2008.
- 3. The Public Elections Act, 2012; Section 14.
- 4. The Local Govt (Amendment) Act 2004
- 5. The Provinces (Amendment) Act 2017
- 6. Eight Establishment Orders 2017

The application of the operational framework on the conduct of boundary delimitation for constituencies and wards centered on:

- 1. Providing periodic updates on the review process to national stakeholders including; the Government of Sierra Leone, House of Parliament, political parties, international development partners, civil society organizations, the media and the National and District Boundary Delimitation Monitoring Committees
- 2. Collaboration with Statistics Sierra Leone for technical and operational assistance in:
 - a. Providing population statistics.
 - b. Drawing draft boundaries for constituencies and wards using Geographic Information System technology.
 - c. Verifying and describing draft boundaries for constituencies and wards.
- 3. District-level consultations with stakeholders on:
 - a. National tables on allocation of seats to Parliament and local councils
 - b. Draft boundaries for constituencies and wards.
- 4. District-level validations by stakeholders of final draft boundaries for constituencies and wards.

The current numbers of constituencies (112) and wards (394) were enacted based on the boundary delimitation processes done in 2006 and 2008 respectively.

The revised numbers of constituencies (132) and wards (446) have resulted from the 2017 boundary delimitation process due to the following factors:

1. The House of Parliament, on 10th May 2016, conveyed the prescription of ordinary seats to be 132 in respect of Ordinary Members of Parliament.

2. The number of multi-member ward localities decreased from five (5) localities in 2008 to four (4) localities in 2017. The reduction of the number of multimember ward localities increased the total number of wards from 394 wards in 2008 to 446 wards in 2017.



William Addo Davies Executive Secretary, National Electoral Commission



Legislative Act to Parliament Constituencies and Their Component Parts - Summary Information Pages

EASTERN REGION

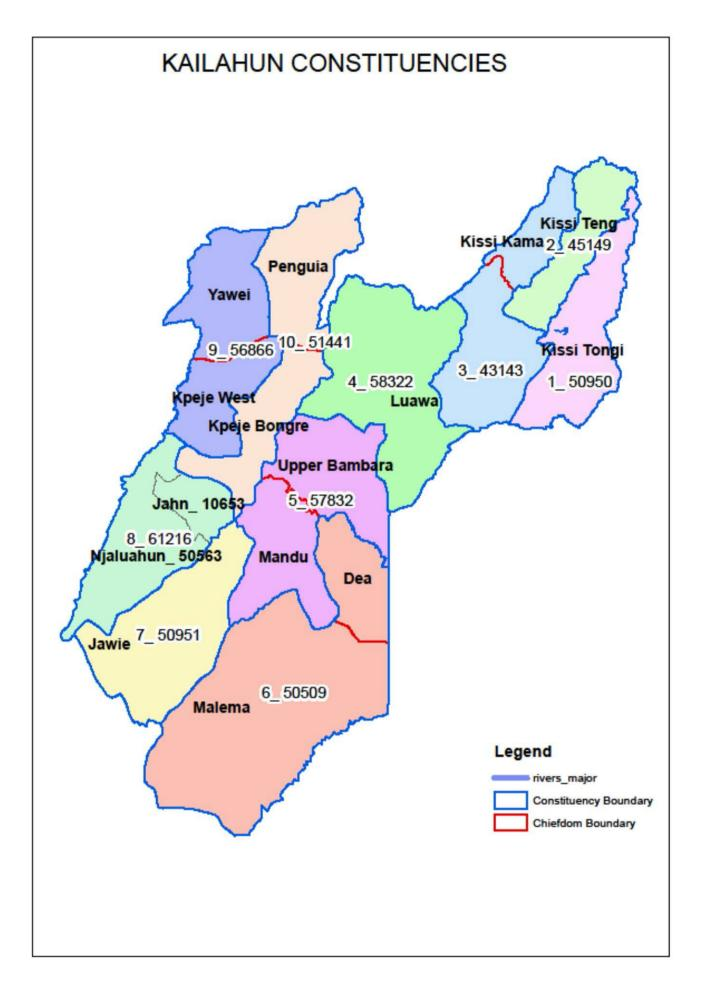
Kailahun District Constituencies

For the purpose of electing Ordinary Members of Parliament, Kailahun District, is hereby divided into **Ten (10)** constituencies as described in the schedule.

CONSTITUENCY	DESCRIPTION
001	This Constituency Consists of the whole of Kissi Tongi Chiefdom. It has a Population of 50,950 .
002	This Constituency Consists of the whole of Kissi Teng Chiefdom. It has a Population of 45 , 149
003	This Constituency consists of the entire Kissy Kama Chiefdom and part of Luawa Chiefdom with the following Sections: Mano-Sewallu, Gbela and Upper Kpombali. It has a population of 43 , 143
004	This Constituency consists of some parts of Luawa Chiefdom with the following Sections: Luawa Foguiya, Gao, Lower Kpombali, Giehun, Mende Buima, Baoma and Mofindor. It has a population of 58,322
005	This Constituency consists of the entire Mandu and Upper Bambara Chiefdoms. It has a population of 57,832
006	This Constituency Consists of the entire Dea and Malema Chiefdoms. It has a population of 50,509
007	This Constituency consists of the whole of Jawie Chiefdom. It has a population of 50,951
008	This constituency consists of the entire Njaluahun and Jahn Chiefdoms. It has a population of 61,216
009	This Constituency consists of the entire Kpeje West and Yawie Chiefdom. It has a population of 56,866
010	This Constituency consists of Penguia and Kpeje Bongre Chiefdoms. It has a population 51,441

Kailahun District

CONST NO.	CHIEFDOM	SECTION	TOTAL
1	Kissi Tongi	All	50,950
-	TOTAL		50,950
2	Kissi Teng	All	45,149
۷	TOTAL		45,149
	Kissi Kama		20,421
		Upper Kpombali	10,945
3	Luawa	Gbela	8,612
		Mano-Sewallu	3,165
	TOTAL		43,143
		Baoma	4,169
		Gao	8,503
		Giehun	6,411
4	Luawa	Lower Kpombali	2,698
-		Luawa Foguiya	30,053
		Mende Buima	2,654
		Mofindor	3,834
	TOTAL		58,322
	Mandu		30,984
5	Upper Bambara		26,848
	TOTAL		57,832
	Dea		13,414
6	Malema		37,095
	TOTAL		50,509
7	Jawie		50,951
	TOTAL		50,951
	Jahn		10,653
8	Njaluahun		50,563
	TOTAL		61,216
	Kpeje West		27,544
9	Yawei		29,322
	TOTAL		56,866
	Kpeje Bongre		25,169
10	Penguia		26,272
	TOTAL		51,441
District Tatal			
District Total			526,379



Kenema District Constituencies

For the purpose of electing Ordinary Members of Parliament, Kenema District, is hereby divided into Eleven (11) Constituencies as described in the schedule.

CONSTITUENCY	DESCRIPTION
011	This constituency consists of the following Chiefdoms: Kandu Leppiama, Small Bo, Niawa and Langrama in the Kenema District. It has a population of 50 126
012	has a population of 59,126
012	This Constituency consists of the following Chiefdoms: Koya, Gaura, Dama and Borgodowehun of Taninahun Section in the Tunkia Chiefdom. It has a population of 63,049
013	This Constituency consists of Nomo and Tunkia Chiefdoms excluding Borgodowehun Village in Taninahun Section in Tunkia Chiefdom. It has a population of 40,946
014	This Constituency consists of the entire Malegohun Chiefdom and part of Lower Bambara Chiefdom with the following Sections: Sei, Fallay, Gboro, Korjei Buima and Korjei Ngieya. It has a population of 54,458
015	This Constituency consists of part of Lower Bambara Chiefdom with the following Sections: Nyawa and Bonya Sections. It has a population of 42,367
016	This Constituency consists of the entire Nongowa Chiefdom in Kenema District. It has a population of 45 , 562
017	This constituency consists of Simbaru, Dodo and Wandor Chiefdoms. It has a population of 60,581
018	This Constituency consists of the entire Gorama Mende Chiefdom. It has a population of 43,359
019	This constituency consists of the following Sections in the Kenema City: Gbo Kakajama-, Airfield, Gbo-Kakajama A- Burma, Gbo-Kakajama A- Lumbebu, Gbo Kakakjama A- Gbomgbotho/Technical, Gbo-lambayama A-Gombu,Gbo lambayama A- kondebotihun, Gbo-lambayama A- Lekpetieh, Gbo Lambayama A- Reservation, Gbo lambayama A- RTI. It has a population of 67,008 .
020	This constituency consists of the following Sections in the Kenema City: Gbo-kakajama A- Lambayama, Gbo kakajama A- Ngaguema, Gbo kakajama A- Shinbeck, Gbo lambayama A- Fonikoh, Gbo lambayanma A- Ndigbuama, Gbo lambayama A- Nyandeyama. It has a population of 66,754
021	This constituency consists of the following Sections in Kenema City: Gbo kakajama A- kissy Town, Gbo kakajama A kpayama, Gbo kakajama A-Ngageuma, Gbo kakajama A-Technical/Gbongbotoh, Gbo kakajama A-Tilorma- Gbenderu. It has a population of 66,681

Kenema District

CONST NO.	CHIEFDOM	SECTION	EAs	TOTAL
	Kandu Leppiama			18,229
	Small Bo			29,498
11 Langrama Niawa TOTAL	Langrama			3,584
	Niawa			7,815
	TOTAL			59,126

	Dama			30,249
	Gaura			18217
12	Коуа			13482
	Tunkia	Taninahun	1 (Borgodowehun)	8,215
	TOTAL			62,547

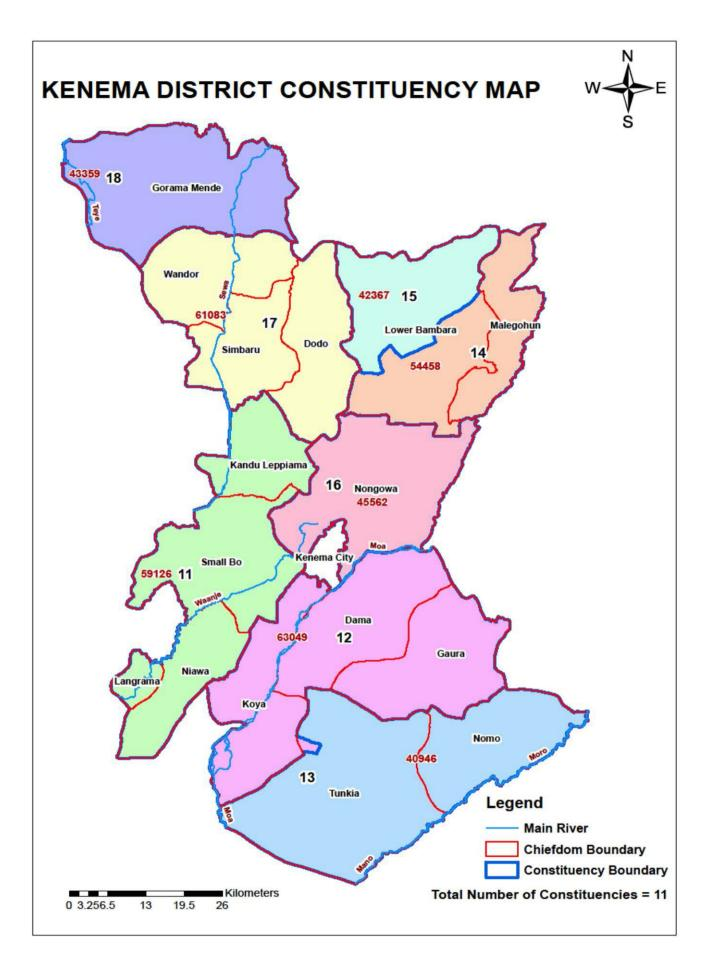
	Tunkia	Daru		3885
		Gegbwema		2374
		Giewoma		4916
		Gorahun		9999
13		Jewahun		2879
		Kuawuma		8035
		Taninahun	Less EA 1 (Borgodowehun)	3367
	Nomo	All		5491
	TOTAL			40,946
	Malegohun	All		20544
		Sei		8111
		Fallay		10054
14		Gboro		8781
		Korjei Buima		2806
	Lower Bambara	Korjei Ngieya		4162
	TOTAL			54,458

		Nyawa	20747
15	Lower Bambara	Bonya	21620
15	TOTAL		42,367

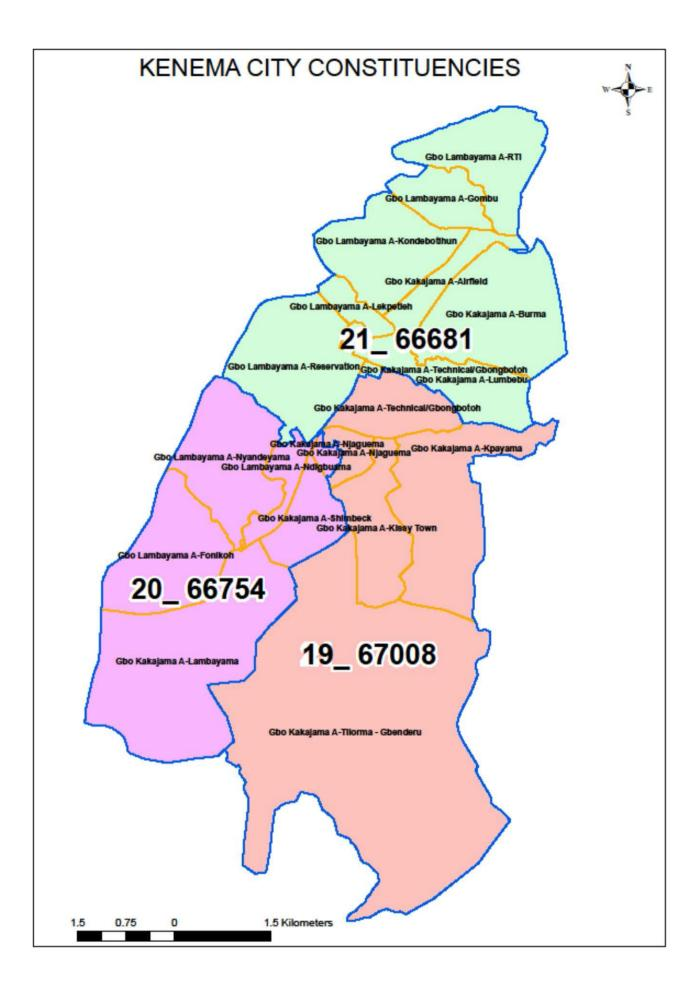
16	Nongowa		45562
16	TOTAL		45,562

	Dodo	23,360
17	Simbaru	17397
17	Wandor	20326
	TOTAL	61,083

18	Gorama Mende	43359
10	TOTAL	43,359
	District Totals	409,448



Kenema Cit		SECTION	EAs	TOTAL
CONST NO.	CHIEFDOM	SECTION	EAS	TOTAL
		Gbo Kakajama A-Kissy Town		12,124
		Gbo Kakajama A-Kpayama		12,132
19	Nongowa			
15	Nongowa	Gbo Kakajama A-Njaguema		9,965
		Gbo Kakajama A- Technical/Gbongbotoh		21,474
		Gbo Kakajama A-Tilorma - Gbenderu		11,313
	TOTAL			67,008
		Gbo Kakajama A-Lambayama		9,520
		Gbo Kakajama A-Njaguema		4,805
20	Nongowa	Gbo Kakajama A-Shimbeck		24,504
20	Nongowa	Cho Lombourne A Ferikeh		F 0F2
		Gbo Lambayama A-Fonikoh		5,953
		Gbo Lambayama A-Ndigbuama		4,325
		Gbo Lambayama A-Nyandeyama		17,647
	TOTAL			66,754
		Gbo Kakajama A-Airfield		780
		Gbo Kakajama A-Burma		11,656
		Che Keleieme A Lumbehu		12,002
		Gbo Kakajama A-Lumbebu Gbo Kakajama A-		12,983
		Technical/Gbongbotoh		2,124
21	Nongowa	Gbo Lambayama A-Gombu		5,101
				5,101
		Gbo Lambayama A-Kondebotihun		13,610
		Gbo Lambayama A-Lekpetieh		2,828
		Gbo Lambayama A-Reservation		15,157
		Gbo Lambayama A-RTI		2,442
	TOTAL			66,681
	Konoma	City Totals	•	200,443



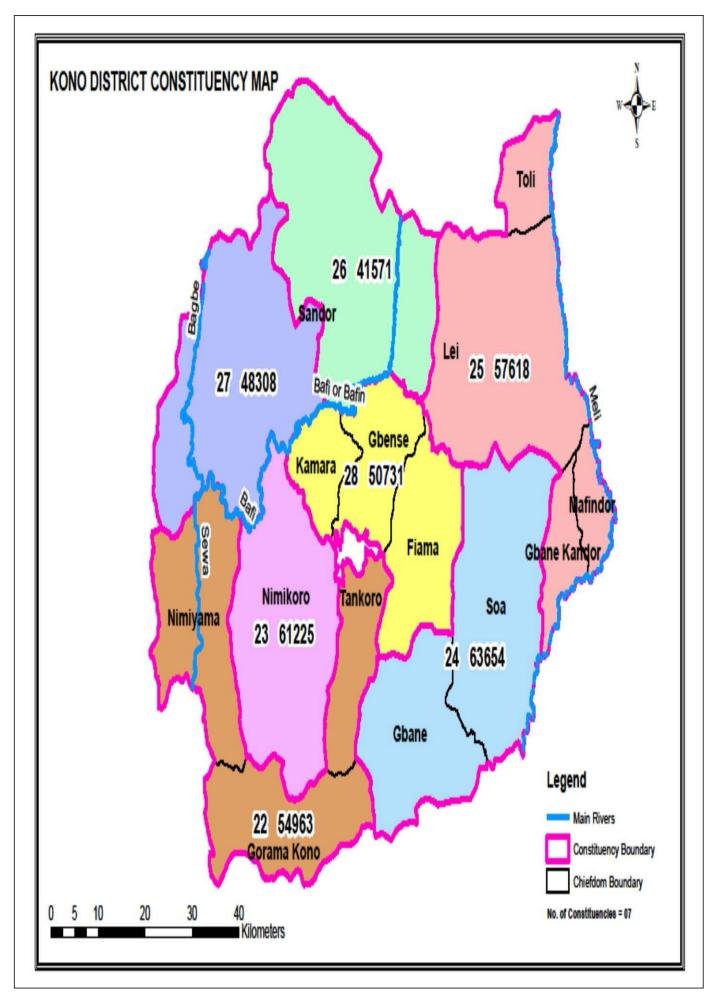
Kono District

For the purpose of electing Ordinary Members of Parliament, Kono District, is hereby divided into Nine (9) Constituencies as described in the schedule.

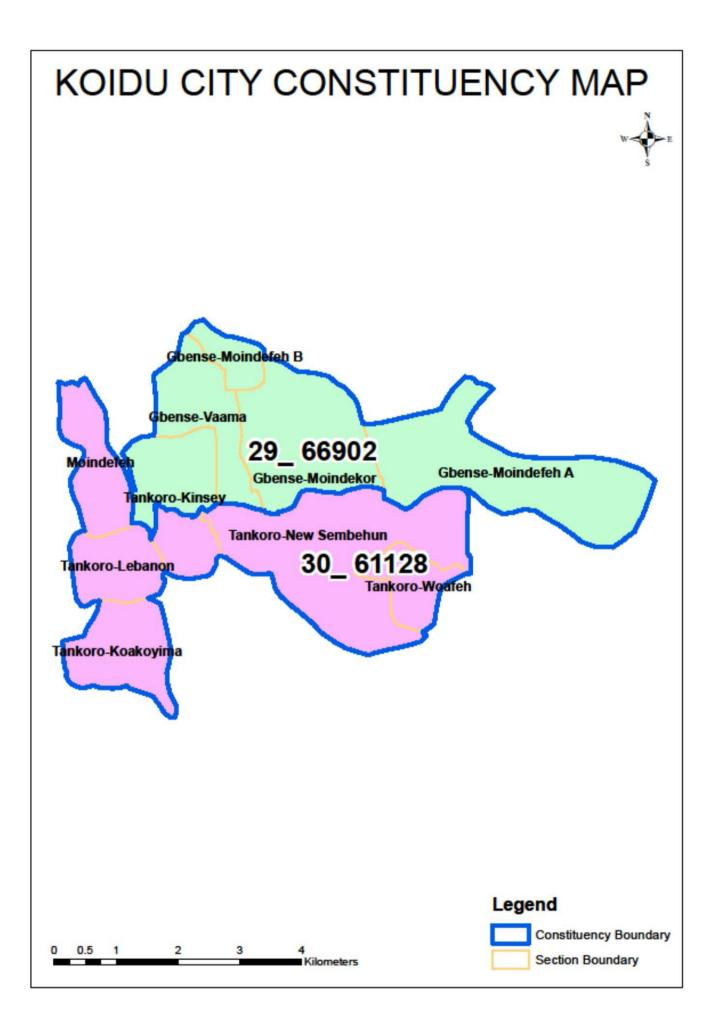
CONSTITUENCY	DESCRIPTION		
022	This Constituency consists of the following Chiefdoms: Goram a Kono, Nimiyama and Tankoro Rural. It has a population of 54,963 .		
023	This Constituency comprises the entire Nimikoro Chiefdom. It has a population of 61,225		
024	This Constituency comprises the following Chiefdoms: Gbane and Soa. It has a population of 63,654		
025	This Constituency consists of the entire Gbane Kandor, Lei, Mafindor and Toli Chiefdoms. It has a population of 57,618		
026	This Constituency comprises part of Sandor Chiefdom with the following sections; Fakongofeh, Kawafeh, Njeikor, Samgbafeh, Sinkongofeh and Sumunjifeh. It has a population of 41,571		
027	This Constituency comprises part of Sandor Chiefdom with the following section; Bafinfeh, Dangbaidu and Yawantanda. It has a population of 48,308		
028	This Constituency comprises the entire Fiama and Kamara Chiefdoms and part of Gbense Rural Chiefdom with the following Sections; Bafinfeh, Banyafeh, Banyakor and Moindekor (with the exception of Gbense Moindekor in the City). It has a population of 50,731		
029	This constituency consists of the following Sections in Koidu City: Moindefeh, Tankoro-Kinsey, Tankoro-Koakoyima, Tankoro-Lebanon, Tankoro-New Sembehun and Tankoro-Woafeh. It has a population of 61,128		
030	This constituency consists of the following Sections in Koidu City: Gbense-Moindefeh A, Gbense-Moindefeh B, Gbense-Moindekor, Gbense- Vaama and Tankoro-Kinsey Sections. It has population of 66,902		

Kono District

CONST NO.	CHIEFDOM	SECTION	TOTAL
	Gorama Kono	All	18,294
22	Nimiyama	All	28,168
22	Tankoro	All	8,501
	TOTAL		54,963
22	Nimikoro	All	61,225
23	TOTAL		61,225
	Gbane	All	24,404
24	Soa	All	39,250
	TOTAL		63,654
	Gbane Kandor	All	11,903
	Lei	All	26,966
25	Mafindor	All	13,703
	Toli	All	5,046
	TOTAL		57,618
		Fakongofeh	4,911
	Sandor	Kawafeh	8,788
		Njeikor	9,325
26		Samgbafeh	5,551
		Sinkongofeh	5,843
		Sumunjifeh	7,153
	TOTAL		41,571
		Bafinfeh	15,334
77	Sandor	Dangbaidu	16,153
27		Yawatanda	16,821
			48,308
	Fiama	All	15,455
20	Gbense	All	15,864
28	Kamara	All	19,412
	TOTAL		50,731
District Total			327,339



	KOIDU CONSTITUENCY			
CONST	SECTION	EAs	TOTAL	
	Gbense-Moindefeh A		12,360	
	Gbense-Moindefeh B		2,514	
29	Gbense-Moindekor		34,283	
	Gbense-Vaama		10,820	
	Tankoro-Kinsey		6,925	
Constituency Total			66,902	
CONST	SECTION		TOTAL	
	Moindefeh		3,368	
	Tankoro-Kinsey		4,007	
30	Tankoro-Koakoyima		11,845	
50	Tankoro-Lebanon		3,971	
	Tankoro-New Sembehun		33,745	
	Tankoro-Woafeh		4,192	
Constituency Total				



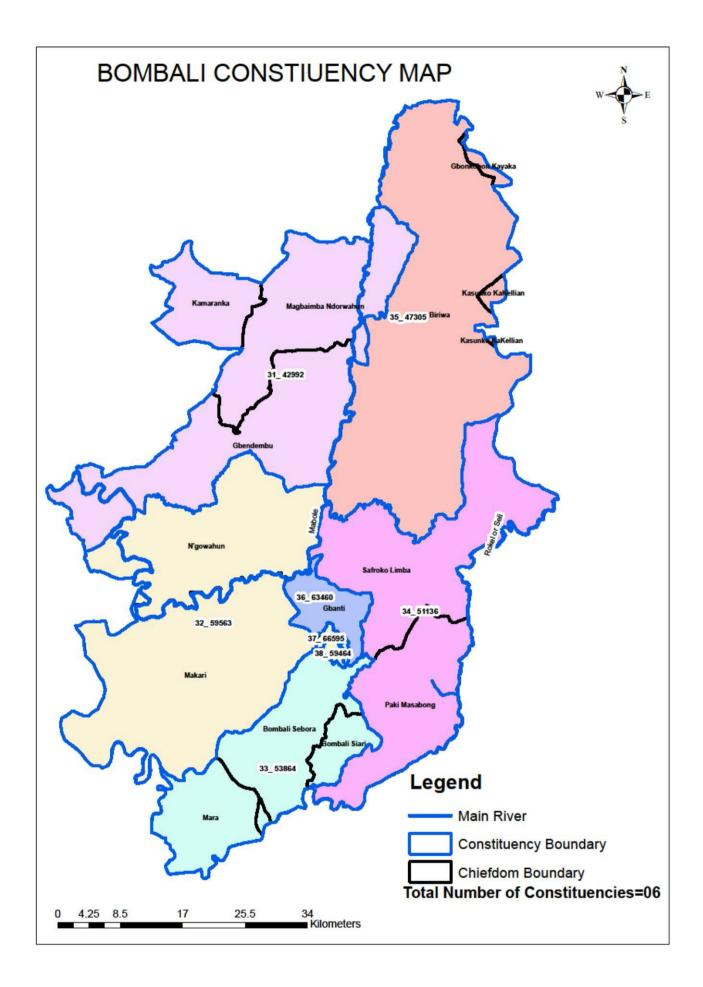
NORTHERN REGION

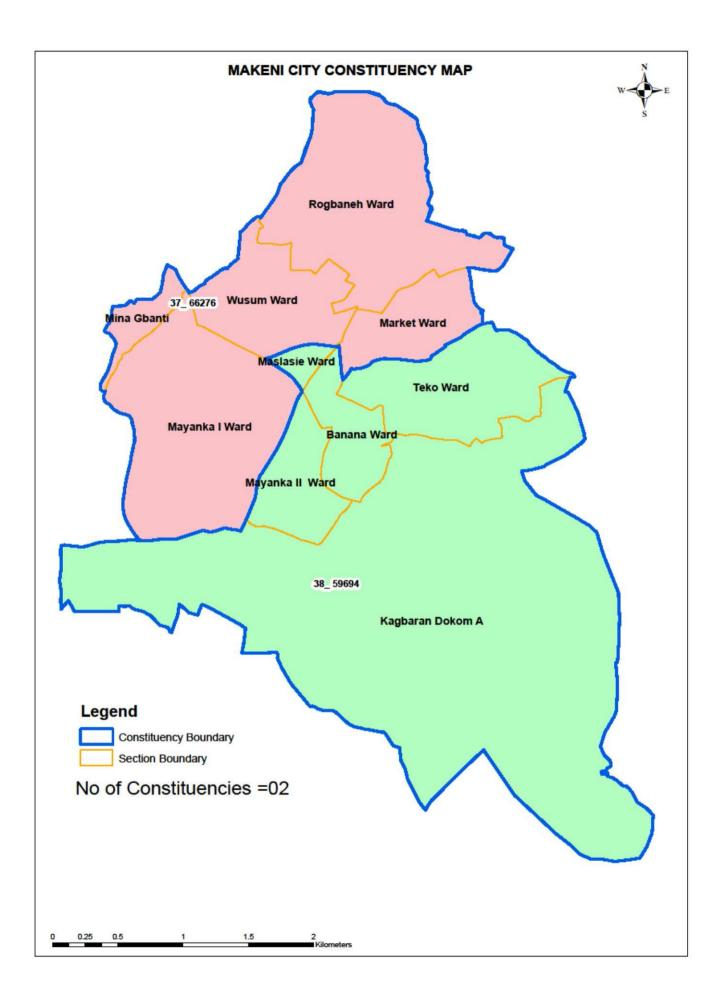
Bombali District

For the purpose of electing Ordinary Members of Parliament, Bombali District, is hereby divided into Eight (8) constituencies as described in the schedule.

CONSTITUE NCY	DESCRIPTION
031	This constituency consists of three chiefdoms in the Bombali District. Namely: Gbendembu, Kamaranka and Magboimba Ndorwahun. It has a population of 42,992
032	This constituency consists of two chiefdoms in the Bombali District. Namely: Makari and N'Gowahun. It has a population of 59,563 .
033	This constituency consists part of Bombali Sebora chiefdom with the following sections. Kafala, Kagbaran Dokom B and Matotoka, Part of Bombali Siari Chiefdom (konta section) and Mara Chiefdom with the following sections (kiamp Kakolo, Mabilafu, Manewa and Mara sections). It has a population of 53,864
034	This constituency consists of two chiefdoms in Bombali District. Namely: Paki Masabong and Safroko Limba. It has a population of 51,136
035	This constituency consists of Biriwa chiefdom in the Bombali District. It has a population of 47,305
036	This constituency consists of the following sections in the Gbanti chiefdom (Gborbana, Mabanta, Masuba, Rosint and part of Mina Gbanti sections EA 1), Bombali Sebora (Rogbaneh Ward). It has a population of 63,460.
037	This constituency consists of part of Bombali Sebora (Makeni City) and have the following sections: Banana Ward, Kagbarah Dokom A, Mayanka II Ward and Tekoh Ward. It has a population of 57,076.
038	This constituency consists of part of Bombali Sebora (Makeni City) market ward section; Maslasie ward, Mayanka I Ward and Wusum Ward. Part of gbanti (Mina Gbanti EA 1, 2, 3). It has a population of 47,564.

Bombali CONST NO.	CHIEFDOM	SECTION	EAs	TOTAL
	Gbendembu			
31	Kamaranka			18,452
				11,852
	Magbaimba Ndorwahun			12,688
	TOTAL			42,992
	Makari			39,215
32	N'gowahun			20,348
	TOTAL			59,563
	Bombali sebora	Kafala		6,340
		Kagbaran Dokom B		14,409
		Matotoka		8,230
	Bombali Siari	Konta		7,434
33	Mara	Kiamp Kakolo		3,964
		Mabilafu		4,246
		Manewa		4,422
		Mara		4,819
	TOTAL			53,864
	Paki Masabong			19,880
34	Safroko Limba			31,256
	TOTAL			51,136
	Biriwa			47,305
35	TOTAL		Ì	47,305
		Gborbana		5,739
		Mabanta		11,455
	Gbanti	Masuba		13,304
36		Mina Gbanti	EA 1	7,716
		Rosint		3,916
	Bombali Sebora	Rogbaneh Ward		21,330
	TOTAL		Ì	63,460
		Banana Ward		7,293
	Bombali Sebora	Kagbaran Dokom A		29,615
37	(Makeni City)	Mayanka II Ward		3,557
		, Teko Ward		16,611
	TOTAL		Ì	57,076
		Market Ward		13,071
	Bombali Sebora	Maslasie Ward		1,523
	(Makeni City)	Mayanka I Ward	1	17,310
38		Wusum Ward		14,324
	Gbanti	Mina Gbanti	EA(2,3)	1,336
	TOTAL			47,564
				17,504
District Tota				422,960





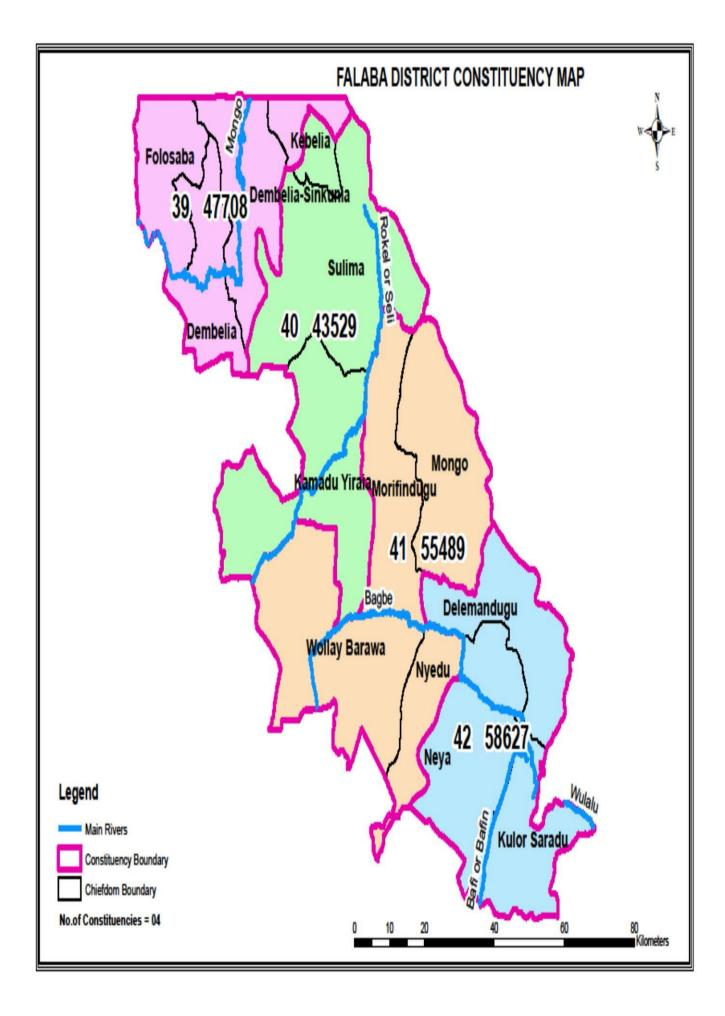
Falaba District

For the purpose of electing Ordinary Members of Parliament, Falaba District, is hereby divided into Four (4) constituencies as described in the schedule.

CONSTITUENCY	DESCRIPTION
	This constituency consists of the entire Dembelia-Sekunia, Dembelia
039	Musaia, Folosaba Chiefdoms and parts of Kebelia Chiefdom with the
	following sections; Nomokoya and Simithiya. It has a population of
	47,708
	This constituency consists of the entire Sulima and Kamadu Yiraia
040	Chiefdoms and parts of Kebelia chiefdom with the following Sections;
	Ganya and Nyalakala. It has a population of 43, 529
	This constituency consists of the following Chiefdoms: Morifindugu,
	Mongo, Nyedu, and Barawa, Wollay. It has a population of 55,489
	This constituency consists of the following chiefdoms; Delmandugu,
042	Neya and Kulor-Saradu. It has a population of 58,627

Falaba District

CONST NO.	CHIEFDOM	SECTION	EAs	TOTAL
	Dembelia-Sinkunia	All		21,449
	Dembelia	All		10,228
39	Folosaba	All		10,691
	Kebelia	Nomokoya		3,429
	Kebena	Simithya		1,911
	TOTAL			47,708
		Ganya		3,286
40	Kebelia	Nyalakala		346
40	Sulima	All		26,667
	Kamadu Yiraia	All		13,230
	TOTAL			43,529
41	Mongo			15,521
	Morifindugu			11,302
	Nyedu			5,090
	Barawa Wollay			23,576
	TOTAL			55,489
	Delemandugu			21,013
42	Kulor Saradu			12,375
72	Neya			25,239
	TOTAL			58,627
District Total				205,353

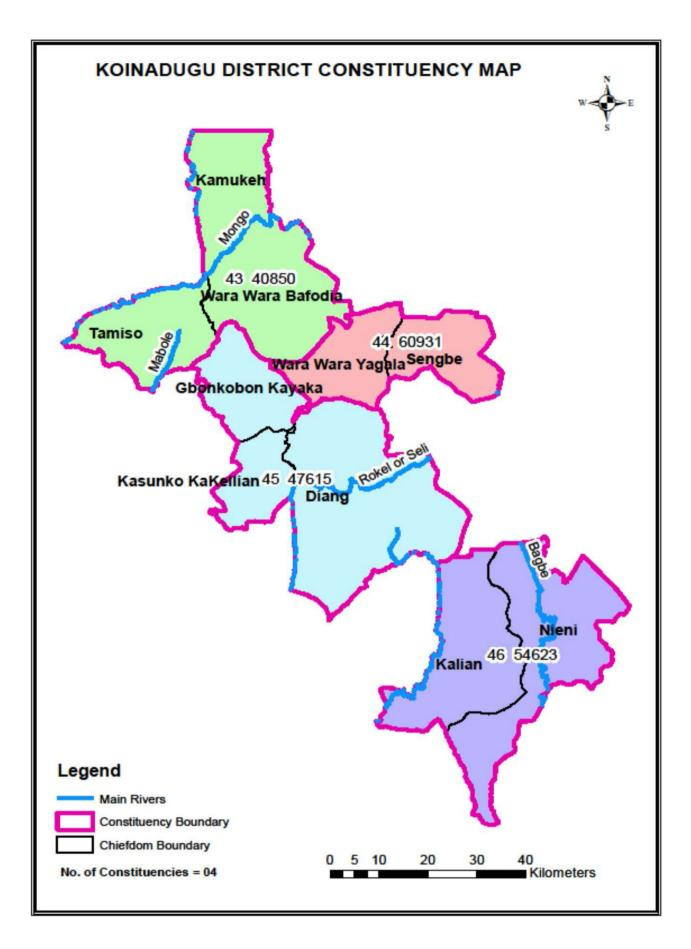


Koinadugu District

For the purpose of electing Ordinary Members of Parliament, Koinadugu District, is hereby divided into Four (4) constituencies as described in the schedule.

CONSTITUENCY	DESCRIPTION		
043	This constituency comprises the following Chiefdoms: Tamiso, Wara Wara Bafodia and Kamukeh. It has a population of 40,850 .		
044	This constituency comprises the following Chiefdoms: Wara Wara Yagala and Sengbe. It has a population of 60,931 .		
045	This constituency comprises the following Chiefdoms: Kasunko-Kakallia, Gbonkobor Kayaka and Diang. It has a population of 47,615 .		
046	This constituency comprises the following Chiefdoms: Kalian and Nieni. It has a population of 54,623 .		

Koinadugu District				
CONST NO.	CHIEFDOM	SECTION	EAs	TOTAL
	Tamiso	Madingo II		731
		Tamiso I		2,605
		Tamiso II		2,908
		Bafodia		6,349
		Kadanso		3,096
		Какоуа		3,044
	Mara Mara Dafadia	Kamagbengben		1,623
43	Wara Wara Bafodia	Madina		548
45		Pampakoh		837
		Semamaia		2,404
		Kamannikie		2,562
		Kambalia		2,889
		Kambia		1,736
	Kamukeh	Kaponpon		2,793
		Kosay		1,030
		Taelia		5,695
	TOTAL			40,850
		Zone 1		4,573
		Zone 2		961
		Zone 3		20,751
	Wara Wara Yagala	Zone 4		2,336
		Zone 5		2,097
		Zone 6		2,989
44		Zone 7		2,438
		Bendugu		4,367
		Bilimaia		3,117
	Sengbe	Heremakono		2,825
		Koinadugu		4,493
		Yogomaia		9,984
	TOTAL			60,931
	IOIAL	Darusalem		333
		Fangama		530
	Kasunko Kakallian	Madingo I		392
	Rusunko Rukunun	Kakallain		2,739
		Kasunko		6,830
		Gbonkobor		5,053
	Gbonkobor Kayaka	Kayaka		2,675
45		Darakuru		8,973
		Gbenekoro		4,483
		Kania		6,620
	Diang	Kondembaia		3,474
		Lengekoro		1,557
		Sokurala		3,956
	TOTAL			
		Kalian		47,615
	Kalian	Kalian		22,267
46	Nieni	Nieni		20,493
		Seradu		11,863
	TOTAL			54,623
District Total				204,019



Tonkolili District Constituencies

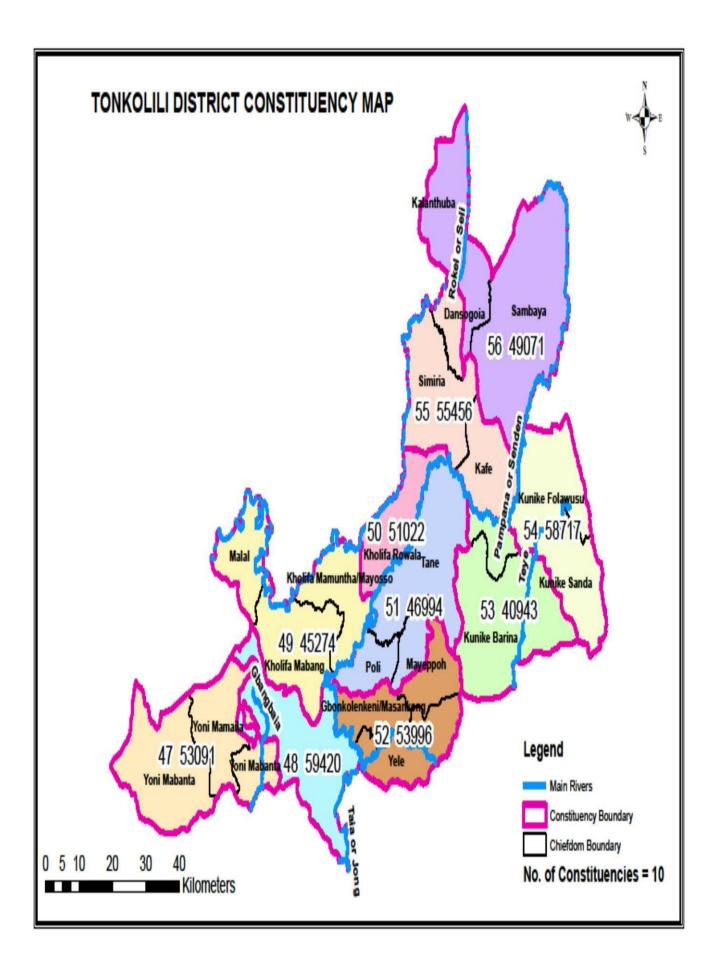
For the purpose of electing Ordinary Members of Parliament, Tonkolili District, is hereby divided into Ten (10) constituencies as described in the schedule.

CONSTITUENCY	DESCRIPTION
047	This constituency comprises the entire Yoni Mabanta Chiefdom and part of Yoni Mamailia Chiefdom with the following Section; Mamaka, Macrogba and Mayira. It has a population of 53,091.
048	This Constituency is made up of part of Yoni Mamailia Chiefdom with the following Sections: Yoni, Gaindema, Foindu, Malompor, and Masengbe. It has a population of 59,420 .
049	This constituency is made up of the entire Kholifa Mabang, K holifa Mamuntha - Mayossoh and Malal Chiefdoms. It has a population of 45 , 274
050	This constituency consists of the entire Kholifa Rowala chiefdom. It has a population of 51, 022
051	This constituency consists of the entire Tane and Poli Chiefdoms and Petifu – Bana Section in M o y e ppo h Chiefdom. It has a population of 46,994
052	This constituency consists of the entire Gbonkolenken-Masakong and Yele Chiefdoms and Moyeppoh Section in Moyeppoh Chiefdom. It has a population of 53,996
053	 This constuituency consists of the entire Konike Barina Chiefdom, Semorkanie Section in Konike Folawuso Chiefdom and Sanda Section in Kunike Sanda Chiefdom. It has a population of 40,943 This constituency consists of part of Konike
054	Folowuso Chiefdom in the following Sections; Thambaya, Rolal and Wana and part of Konike Sanda Chiefdom with the following sections; Thamah, Masingbi and Yenkeh. It has a population of 58,717
055	This constituency is made up of the entire Kafe and Simiria Chiefdoms and part of Dansogoia Chiefdom with the f ollowing Sections: Bassaia and Bumbuna. It has a population of 55,456
056	This constituency consists of the entire Sambaya and Kalanthuba Chiefdoms and part of Danso goi a with the following section; Kemedugu, and Songoni. It has a population of 49,071

Tonkolili District

CONST NO.	CHIEFDOM	SECTION	TOTAL
		Makeni Rokefula	8,497
		Malanchor	7,805
		Petifu	8,593
47	Yoni Mabanta	Ronietta	8,406
47		Mamaka	10,110
		Mayira	4,618
	Yoni Mamailia	Macrogba	5,062
	TOTAL		53,091
		Foindu	6,126
		Gaindema	34,373
48		Malompor	1,883
48		Masengbe	5,416
	Yoni Mamailia	Yoni	11,622
	TOTAL		59,420
	Kholifa Mabang	All	16,666
40	Kholifa Mamuntha/Mayosso	All	15,106
49	Malal	All	13,502
	TOTAL		45,274
	Kholifa Rowala		51,022
50	TOTAL		51,022
	Tane	All	33,285
		Lower Polie	4,819
51	Polie	Upper Polie	3,331
•-	Moyeppoh	Petifu Bana	5,559
	TOTAL		46,994
	Moyeppoh	Moyeppoh	13,167
	Gbonkolenkeni/Masankong	All	17,090
52	Yele	All	23,739
	TOTAL		53,996
	Kunike Barina	All	25,245
	Kunike Folawoso	Semorkanie	2,980
53	Kunike Sanda	Sanda	12,718
	TOTAL		40,943
		Thambaya	7,545
		Rolal	6,356
	Kunike Folawoso	Wana	6,663
54		Masingbi	15,007
54		Thamah	
	Kunike Sanda		13,223
		Yenkeh	9,923
	TOTAL		58,717
	Kafe		8,685
55	Simiria	Dessie	27,985
	Dansogoia	Bassia	6,504

		Bumbuna	12,282
	TOTAL		55,456
56		Kemedugu	2,610
	Dansogoia	Songoni	3,058
	Kalanthuba	All	11,410
	Sambaya	All	31,993
	TOTAL		49,071
District Total			513,984



North Western Region

Kambia District Constituencies

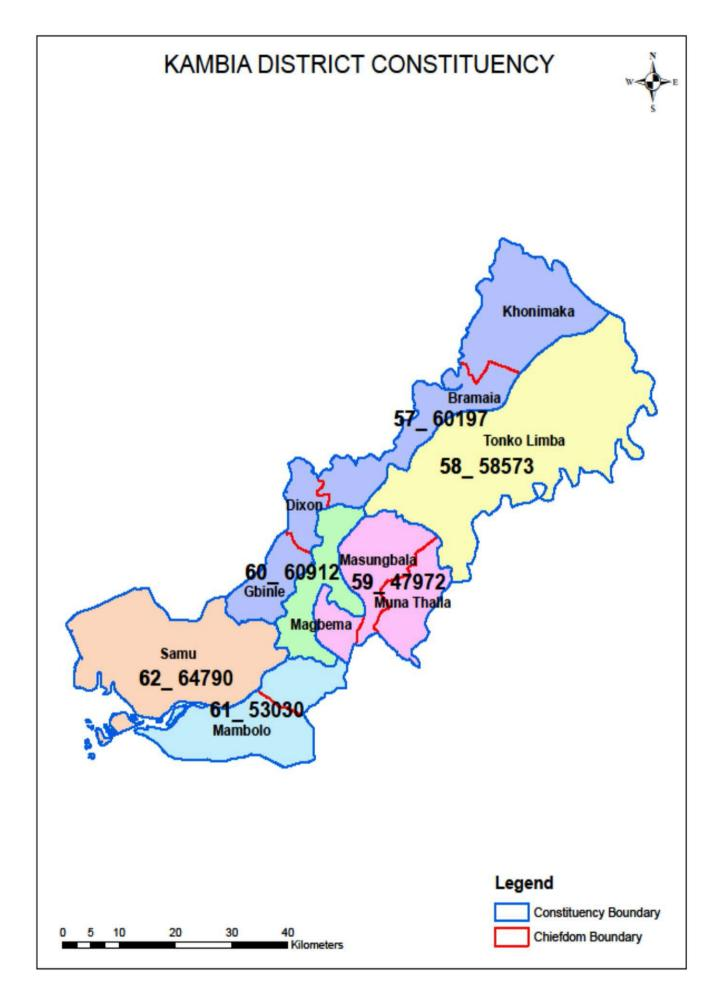
For the purpose of electing Ordinary Members of Parliament, Kambia District, is hereby divided into Six (6) constituencies as described in the schedule.

CONSTITUENCY	DESCRIPTION
057	This Constituency comprises the entire Gbinle, Dixon and
	Bramaia Chiefdoms. It has a population of 60,197
059	This Constituency comprises the entire Tonko Limba
058	Chiefdom. It has a population of 58, 573
	This Constituency comprises the entire Masungbala and
059	MunuThalla Chiefdoms and Kamba Section in the Magbema
	Chiefdom. It has a population of 47,972
	This Constituency comprises the following Sections in
060	M a g b e m a Chiefdom: Rokupr, Robat, Kambia and Tormina. It has a
	population of 60,912 .
	This Constituency comprises the entire Mambolo Chiefdom and the
061	following sections in Magbema Chiefdom: Bombeh and Kargbulor. It
	has a population of 53,030
0(2	This Constituency comprises the entire Samu Chiefdom. It has a
062	population of 64, 790

Kambia District

Const. No.	Chiefdom	Section	EAs	Population
		Mafaray		3,006
	Dixon	Maton		2,297
		Kalangba		2,687
		Gbinle		886
		Katalan		1,997
	Gbinle	Rogberay		5,275
		Sanda		2,532
		Таwuya		4,753
		Dramania /Seduya A		1,043
57		Dramania /Seduya B		816
		Fillighunyie		1,684
		Fortomboyie		2,775
		Gberekhuray/Turaya		3,556
	Bramaia	Kabaya		3,410
		Kanku-Bramaia		7,635
		Konta		2,963
		Kufuru/Bugami		1,911
		Kukuna		10,122
		Teneba/Bramaia		849
	TOTAL			60,197
		Bubuya		18,301
		Kamassassa		10,369
		Kathanthineh		11,499
58	Tonko Limba	Magbonkoh		7,059
		Mamankoh		6,135
		Yebaya		5,210
	TOTAL			58,573
		Benna		2,633
		Kawula		4,689
	Masungbala	Nonko		4,189
		Samu		4,168
		Barmoi		2,615
		Kayenkassa		2,736
59		Mapolon		1,683
		Maserie		1,080
	Muna Thalla	Matengha		875
		Matilba		1,623
		Sumbuya		2,653
		Thalla		2,853
	Magbema	Kamba		16,175
	TOTAL			47,972
		Kambia		25,594
		Robat		15,525
60	Magbema	Rokupr		16,508
		Tormina		3,285

	TOTAL		60,912
	Maghama	Bombe	5,744
	Magbema	Kargbulor	9,334
		Kalenkay	4,157
		Mambolo	5,372
61		Matetie	6,141
01	Mambolo	Mayakie	3,640
	Wallbolo	Robis	5,641
		Rotain Bana	4,274
		Rowollon	4,340
		Tombo-Wallah	4,387
	TOTAL		53,030
		Bubuya	2,690
		Kassiri	10,665
		Коуа	2,290
		Kychom	9,891
		Lusenia	1,672
62	Samu	Mafufuneh	2,936
02	Santa	Makuma	10,961
		Mange	2,369
		Mapotolon	7,375
		Moribaia	7,970
		Rokon	2,311
		Rosinor	3,660
	TOTAL		64,790
	Grand Tot	al	345,474



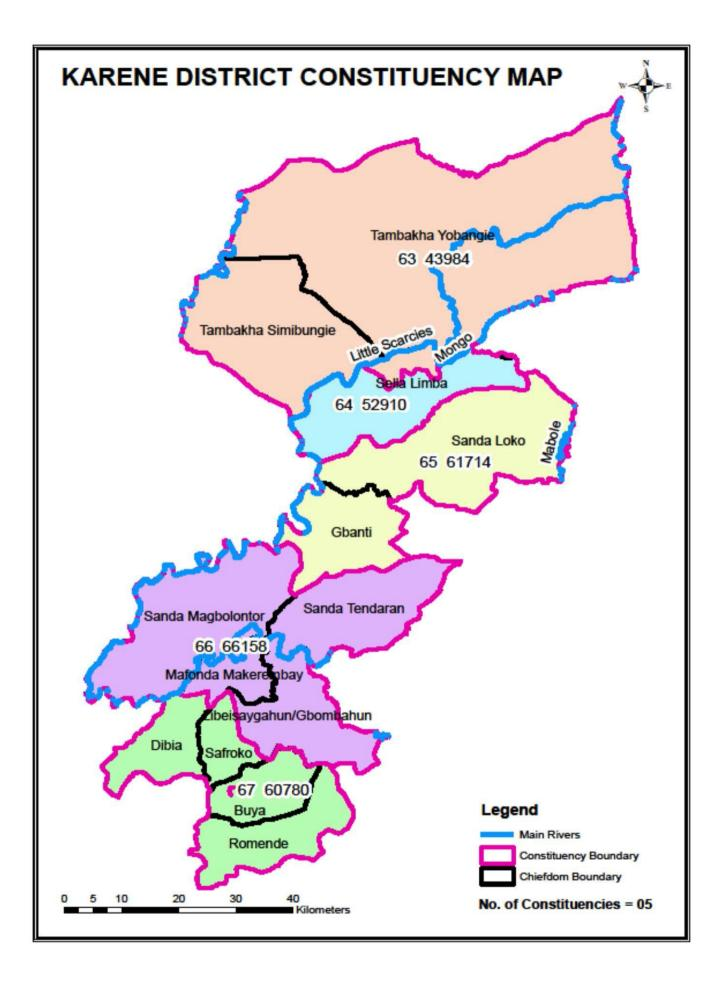
Karene District Constituencies

For the purpose of electing Ordinary Members of Parliament, Karene District, is hereby divided into Five (5) constituencies as described in the schedule.

CONSTITUENCY	DESCRIPTION		
	This constituency consists of the entire Tambakha Yobangie, Tambakh Simibungie and part of Sella Limba Chiefdom [Samia section]. It has population of 43,984		
064	This constituency consists of Sella Limba Chiefdom with the exception of Samia section. It has a population of 52,910		
065	This constituency consists of the entire Sanda Loko and Gbanti Chiefdoms. It has a population of 61,714		
	This constituency consists of the entire Sanda Tendaran, Sanda Magolontor, Mofonda Makerembay and Libeisaygahun/Gbombahun Chiefdoms. It has a population of 66,158		
067	This constituency consists of the entire Safroko Dibia, Buya and Romende Chiefdoms. It has a population of 60,780		

Karene District

CONST NO.	CHIEFDOM	SECTION	EAs	TOTAL
	Tambakha Simibungie	All		14030
62	Tambakha Yobangie	All		24463
63	Sella Limba	Add Samia		5491
	TOTAL			43,984
64	Sella Limba	Less Samia		52910
64	TOTAL			52,910
	Sanda Loko			45075
65	Gbanti			16639
	TOTAL			61,714
	Libeisaygahun/Gbombahun			11770
	Mafonda Makerembay			4429
66	Sanda Magbolontor			23731
	Sanda Tendaran			26228
	TOTAL			66,158
	Виуа			13174
	Dibia			15519
67	Romende			21107
	Safroko			10980
	TOTAL			60,780
District Total				285,546



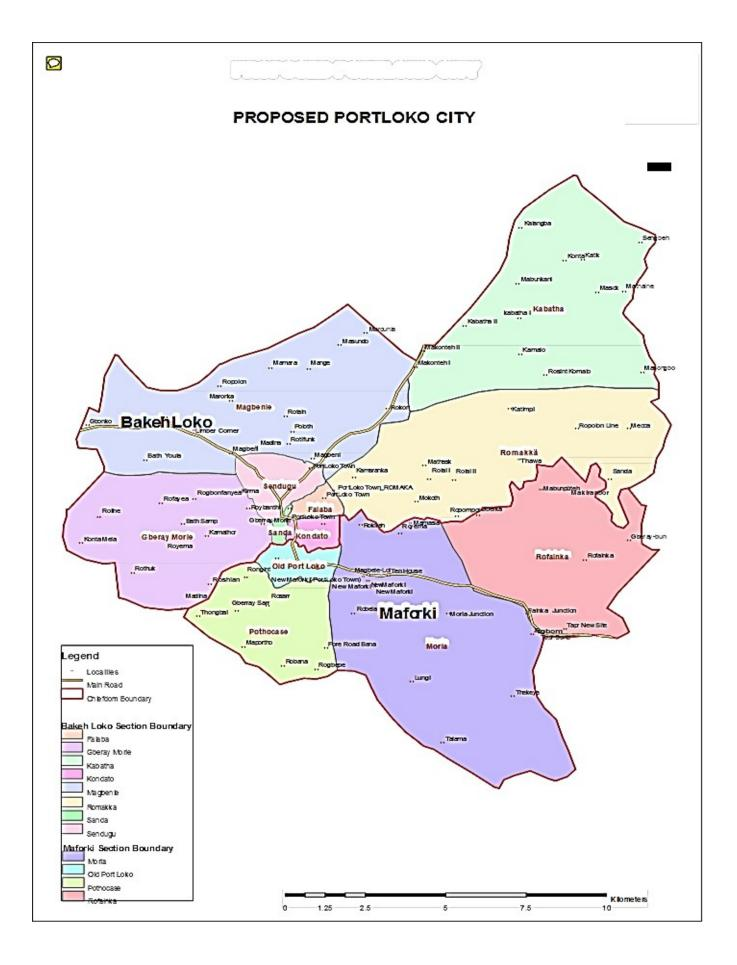
Port Loko District Constituencies

For the purpose of electing Ordinary Members of Parliament, Port Loko District, is hereby divided into Ten (10) constituencies as described in the schedule.

CONSTITUENCY	DESCRIPTION
	This constituency comprises the entire Maconteh, Bureh and Kasseh Chiefdoms, part of Bakeh Loko Chiefdom with the following sections; part of Gberray Morie, Malal and Tauwa including Katonga section in Kamasondo Chiefdom. It has a population of 51,514
069	This constituency comprises the parts of Maforki, Thainkatopa and Makama Chiefdoms, including Petifu Madina section in Marampa Chiefdom, Magbokorr and Mannah sections in Kamasondo Chiefdom. It has a population of 64,847
070	This constituency consists of parts of Marampa Chiefdom: Magbele, Mange, Marampa A, Marampa B, Mawullay, Rogballan and Rolankoloh. It has a population of 55,934
071	This constituency consists of the entire Masimera Chiefdom. It has a population of 40,843
072	This constituency consists of eight Sections in the Koya Chiefdom: Fondu, part of Foredugu, Mahera, Mathene, Mawoma, Rokel, Rosarr and part of Roponka (EA6). It has a population of 44,649
073	This constituency consists of fourteen Sections in the Koya Chiefdom: Benkia, Futa, Gbabai, Kagbala A, Kagbala B, Mandoma, Magbeni, Marega, Mathire, Robia, Parts of Roponka, Sanda, Tumba and parts of Foredugu. It has a population of 40,528
074	This constituency comprises the following Sections in Lokomasama Chiefdom: Gbainty, Mapiterr, Matheng, Petifu, Royema, Yurika and Four Sections in Kamasondo Chiefdom: Benkia, Kantaya, Kamasodo and Konta. It has a population of 67,007
	This constituency consists of eight Sections in Bakeh Loko Chiefdom: Falaba, Kabata, Kondato, Magbeni, Romaka, Sanda, Sendugo and parts of Gberray Morie and also four sections in Maforki Chiefdom: Old Port Loko, Pothocase, Moria and part of Rofinka. It has a population of 43,037
076	This constituency consists of parts of Kafu Bullom Chiefdom: Kasongha, Mamanki, Rosint and Yongro. It has a population of 56,215
	This constituency consists of parts of Kafu Bullom Chiefdom: Forokoya, Lungi, Mahera and Mayaya and Komrabai Sections in Lokomasama Chiefdom. It has a population of 66,291

Port Loko City

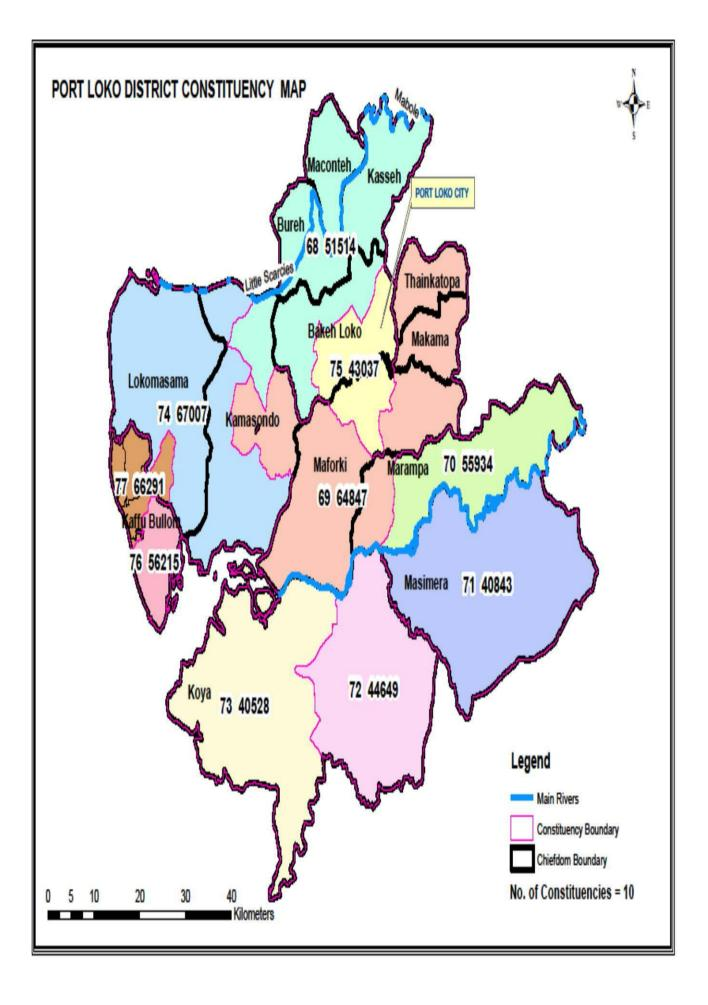
CONST NO.	CHIEFDOM	SECTION	EAs	TOTAL
		Falaba		5112
		Kabata		2180
		Kondato		6795
	Bakeh Loko	Magbeni		2399
	Daken LOKO	Romaka		2957
75		Sanda		2610
/5		Sendugu		11272
		Gberray Morie	EA(10,11,12,13)	1680
	Maforki	Old Port Loko		2472
		Pothocase		1774
		Moria		2742
		Rofinka	EA(2,3,5)	1044
City Total		TOTAL		43,037



ort Loko District	CHIEFDOM	SECTION	EAs	TOTAL
		Kaiyeabor		4,171
		Mabombo		3,069
	Maconteh	Minthormore		2,762
		Kambia Morie		2,620
		Konta Ferry		561
		Kalangba		5,157
	Bureh	Makana		1,931
	buren	Rogbla		1,466
		Mamanka		1,053
68		Mange Morie		1,686
08		Yali-Sanda		1,192
		Barmoi		2,444
		Kagbanthama		2,024
		Marenka		4,866
		Romeni		2,179
	Kasseh	Rotifunk		2,998
	Kamasondo	Katonga		3,562
		Gberray Morie	EA(1 to 9)	2,998
		Malal		3,654
	Bakeh Loko	Таиуа		1,121
		TOTAL		51,514
		Batpolon		6,664
		Gberray Bana		1,788
	Gberray Thunkara		4,166	
		Gbonko Mayira		2,242
		Komrabai-Waterloo		1,875
		Maboni		2,224
		Maforay		1,203
		Magbankitha		1,446
		Magbengbeh		550
		Makorobolai		2,235
		Mamanso		1,350
69		Mapolie		1,995
		Maronko		496
		Marunia		1,625
		Massebay		2,432
	Maforki	Mathera		2,755
		Rofainka	EA(1,4)	908
		Kanu		2,904
		Kargbo		1,902
	Thainkatopa	Konkorie		5,493
		Magbapsa		3,059
		Malakuray		3,456
	Makama	Kambia		2,999

	Marampa	Petifu Madina		3,389
	Kamasondo	Magbokorr		1,488
		Mannah		4,203
		TOTAL		64,847
		Magbele		3,180
		Mange		2,977
		Marampa B		6,164
70		Marampa A		34,163
70	Marampa	Mawullay		4,340
		Rogballan		2,810
		Rolankonoh		2,300
		TOTAL		55,934
		Biki		3,864
		Biss-Manika		2,694
		Katick		2,004
		Maconteh		4,304
		Mamalikie		2,584
		Masimera		2,002
71	Masimera	Matuku		3,848
		Mayola-Thatha		5,210
		Nonkoba		1,663
		Rokel		2,323
		Rokon/Komboya		7,245
		Yoni-Pet		3,102
		TOTAL		40,843
		Foredugu	Less EA2	8,062
		Fondu		11,178
		Mahera		2,570
		Matheneh		7,985
72	Коуа	Mawoma		9,140
		Rokel		1,975
		Rosarr		3,521
		Roponka	EA(6)	218
		TOTAL		44,649
		Benkia		2,759
		Futa		1,048
		Gbabai		2,550
		Kagbala A		4,119
		Kagbala B		1,951
		Mandoma		4,202
73	Коуа	Magbeni		6,326
		Marefa		2,755
		Mathirie		3,141
		Robia		2,410
		Roponka	EA(1 to 5)	2,625
			· /	_,==

		Tumba		2,567
		Foredugu	Add EA2	474
		TOTAL		40,528
		Benkia		2,439
	Kamasondo	Kantaya		1,445
	Kamasonuo	Kamasondo		13,612
		Konta		3,234
74	Lokomasama	Gbainty		15,266
74		Mapiterr		1,510
		Matheng		4,511
		Petifu		2,559
		Royema		2,417
		Yurika		20,014
		TOTAL		67,007
		Kasongha		28,874
76	Kaffu Bullom	Mamanki		7,203
70		Rosint		14,116
		Yongro		6,022
		TOTAL		56,215
		Foronkoya		29,944
	Kaffu Bullom	Lungi		13,385
77		Mahera		9,967
		Mayaya		10,979
	Lokomasama	Komrabai		2,016
		TOTAL		66,291
District Total				487,828



SOUTHERN REGION

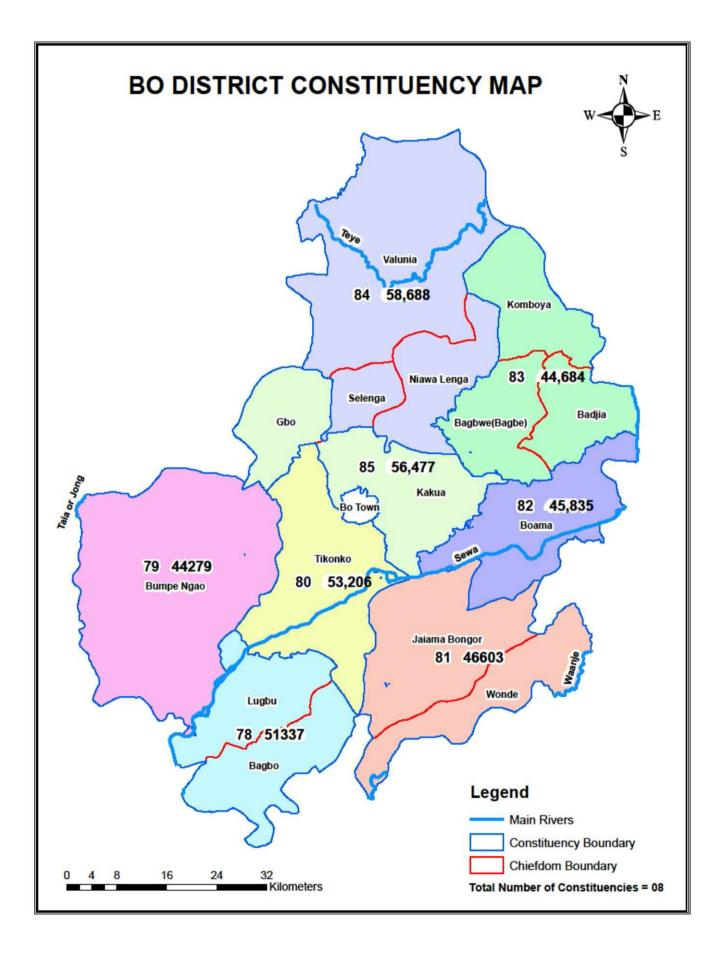
Bo District Constituencies

For the purpose of electing Ordinary Members of Parliament, Bo District, is hereby divided into Eleven (11) constituencies as described in the schedule.

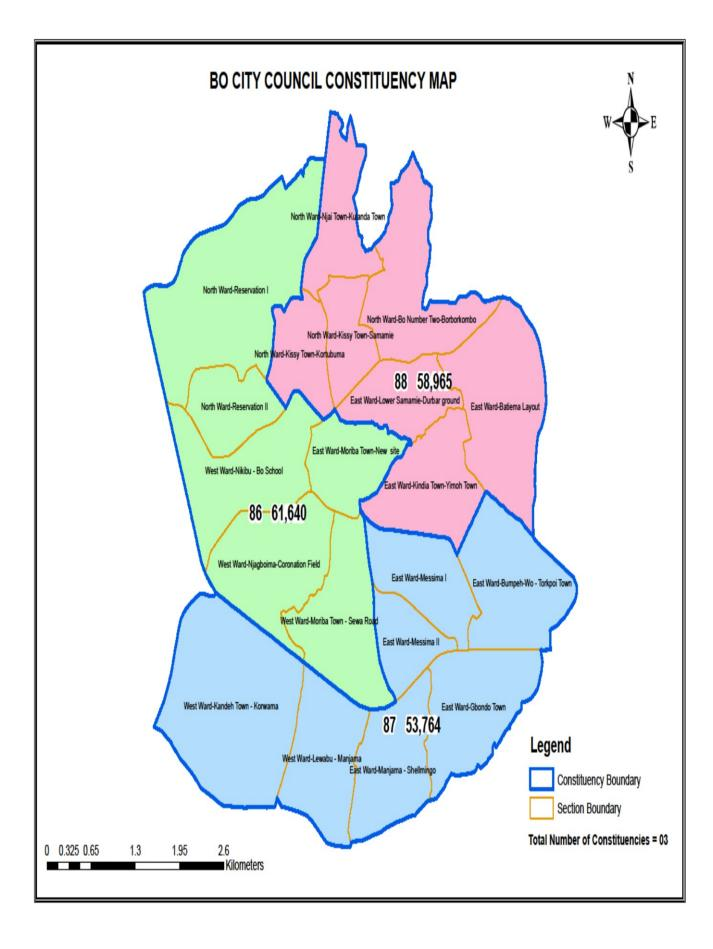
CONSTITUENCY	DESCRIPTION
078	The Constituency consists of Lugbu and Bagbo Chiefdoms. It has a population of 51,337
079	This Constituency consists of the entire Bumpeh Ngao Chiefdom. It has a population of 44,279
080	This Constituency consists of the entire Tikonko Chiefdom. It has a population of 53,206
081	This Constituency consists of Wonde, Jaiama and Bongor Chiefdoms. It has a population of 46,603
082	This Constituency consists of the entire Baoma Chiefdom. It has a population of 45 ,835
083	This Constituency consists of Bagbwe, Badjia and Komboya Chiefdoms. It has a population of 44,684
084	This Constituency consists of the following Chiefdoms: Valunia, Selenga and Niawa Lenga. It has a population of 58,688
085	This Constituency consists of part of Kakua Chiefdom with the following sections: Kakua and Gbo. It has a population of 56,477
086	This Constituency consists of six Sections: Reservation 1 and Reservation 2, Nikibu – Bo School, Njaboima – Coronation Field, Moriba Town – Sewa Road and Moriba Town New Site. It has a population of 61,640 .
087	This Constituency consists of seven Sections in Bo City: Messima 1 and 2, Bumpeh-wo-Torpoi Town, Gbondo Town, Manjama Shellmingo, Lewabu Manjama and Kandeh town - kowama. It has a population of 53,764.
088	This Constituency comprises seven Sections: Kissy Town, Kortubuma, Kissy Town – Samamie, Njai Town, Kulanda Town, Bo No. 2- Borbor Kombu, Lower Samamie – Durba Ground, Batiema Layout and Kindia Town – Yimoh Town. It has a population of 58,965 .

Bo District

CONST NO.	CHIEFDOM	SECTION	TOTAL
78	Bagbo		25,884
70	Lugbu		25,453
	TOTAL		51,337
79	Bumpe Ngao		44,279
	TOTAL		44,279
80	Tikonko		53,206
	TOTAL		53,206
	Bongor		16,305
81	Jaiama		14,993
	Wonde		15,305
	TOTAL		46,603
82	Boama		45,835
	TOTAL		45,835
	Badjia		8,135
83	Bagbwe(Bagbe)		20,926
	Komboya		15,623
	TOTAL		44,684
	Niawa Lenga		13,955
84	Selenga		9,175
	Valunia		35,558
	TOTAL		58,688
85	Gbo Kakua		5,403
			51,074
	TOTAL		56,477
District Totals			401,109



CONST NO.	CHIEFDOM	SECTION	TOTAL
	East Ward-Moriba Town-New site		14,907
	North Ward-Reservation I		6,445
86	North Ward-Reservation II		2,252
00	West Ward-Moriba Town - Sewa Road		16,464
	West Ward-Nikibu - Bo School		8,087
	West Ward-Njagboima-Coronation Field		13,485
			61,640
	East Ward-Bumpeh-Wo - Torkpoi Town		9,580
	East Ward-Gbondo Town		6,253
	East Ward-Manjama - Shellmingo		10,184
87	East Ward-Messima I		7,088
	East Ward-Messima II		6,431
	West Ward-Kandeh Town - Korwama		8,425
	West Ward-Lewabu - Manjama		5,803
			53,764
	East Ward-Batiema Layout		3,743
	East Ward-Kindia Town-Yimoh Town		12,111
	East Ward-Lower Samamie-Durbar ground		10,294
88	North Ward-Bo Number Two-Borborkombo		10,729
	North Ward-Kissy Town-Kortubuma		7,797
	North Ward-Kissy Town-Samamie		8,850
	North Ward-Njai Town-Kulanda Town		5,441
			58,965
	City Totals		174,369



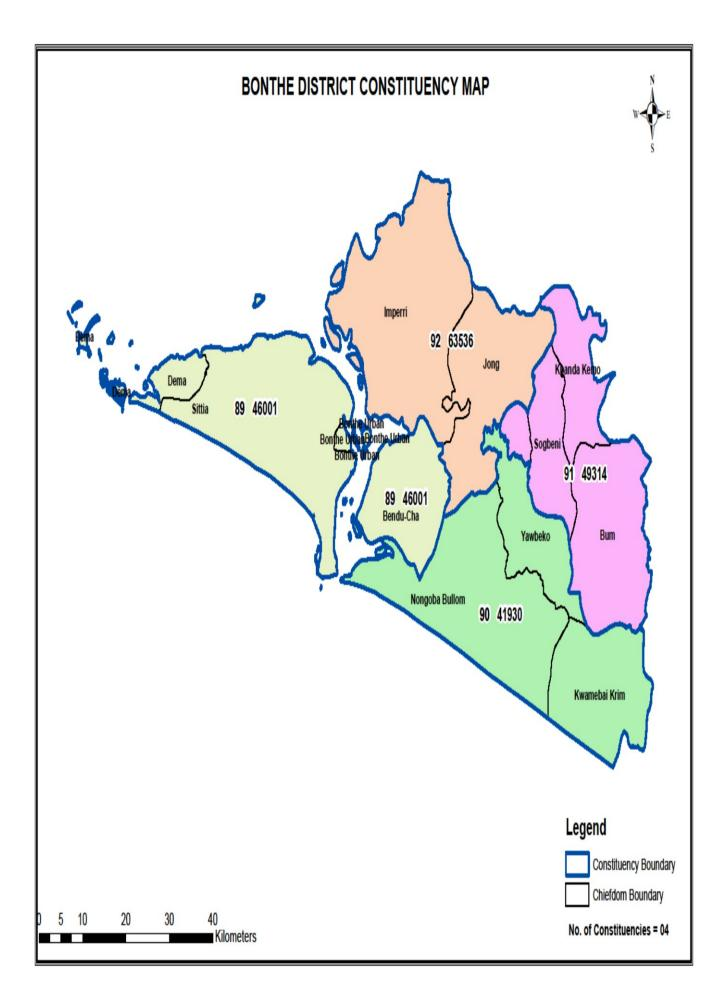
Bonthe District Constituencies

For the purpose of electing Ordinary Members of Parliament, Bonthe District, is hereby divided into Four (4) constituencies as described in the schedule.

CONSTITUENCY	DESCRIPTION
089	This Constituency comprises the following Chiefdoms: Bonthe Urban, Sittia, Bendu-Cha and Dema. It has a population of 46,001
090	This Constituency comprises the following Chiefdoms: Nongoba Bullom, Kwamebai Krim and Yawbeko. It has a population of 41,930
091	This constituency comprises the following: Kpanda Kemoh, Sogbeni Bum Chiefdoms and Beyinga Section in the Jong Chiefdom. It has a population of 49,314
092	The constituency consists of the following Chiefdoms: Imperri and all Sections in Jong excluding Beyinga Section. It has a population of 63,536

Bonthe District

CONST NO.	CHIEFDOM	SECTION	TOTAL
	Bendu-Cha		7,168
89	Bonthe Urban		10,075
05	Sittia		21,347
	Dema		7,411
			46,001
	Kwamebai Krim		14,289
90	Nongoba Bullom		20,060
	Yawbeko		7,581
			41,930
	Bum		24,339
91	Kpanda Kemo		10,438
91	Sogbeni		10,863
	Beyinga(Jong)		3,674
			49,314
92	Imperri		29,720
	Jong (Excluding Beyinga)		33,816
			63,536
District Totals			200,781



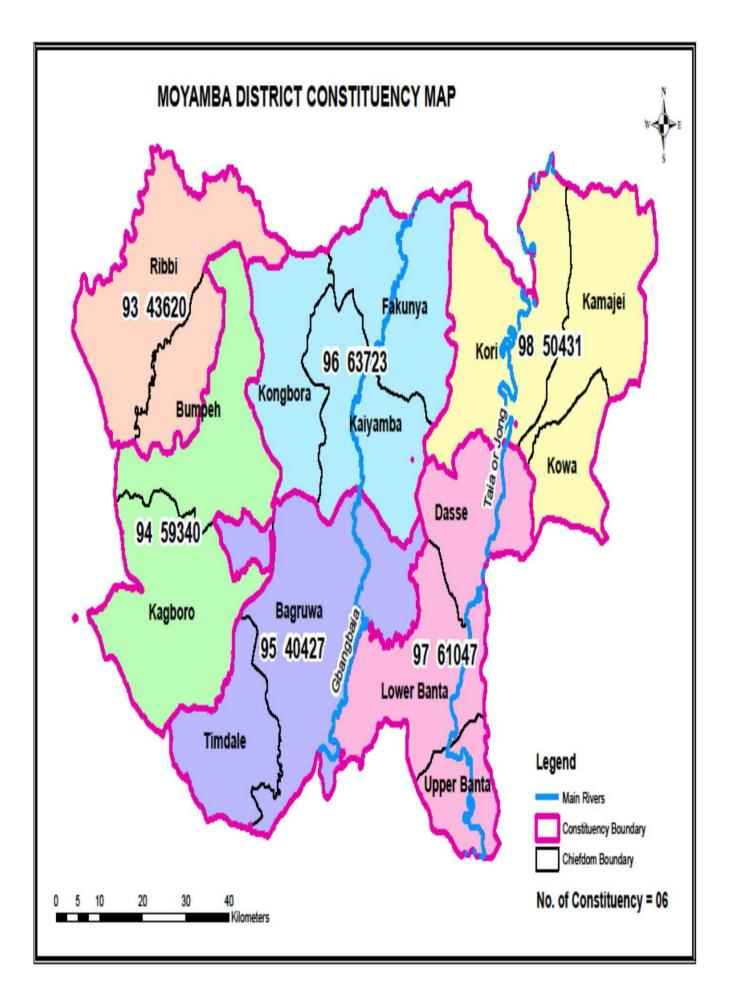
Moyamba District Constituencies

For the purpose of electing Ordinary Members of Parliament, Moyamba District, is hereby divided into Six (6) Constituencies as described in the schedule.

CONSTITUENCY	DESCRIPTION		
	This Constituency comprises of entire Ribbi Chiefdom and part of		
093	Bumpeh Chiefdom with the following sections: Kassipoto, Bellentin,		
	Mokebbie, Saiama and Motobon. It has a population of 43,620		
	This Constituency comprises part of Bumpeh chiefdom with the		
094	following Sections: Greema, Massah, Bumpeh, Yengessa, Moforay,		
	Moyeamie, Samu and Mamu and part of Kagboro Chiefdom with the		
	following sections: Rembie, Youndu, Moyah, Mambo, Mokobo,		
	Mobeh, Mofuss, Tassor, Bendu and Mano, Thumba, Mokebay,		
	Bumpetoke, Mopaileh, Mokandor and Konolor. It has a population of		
	59,340		
	This Constituency consists of three Sections in Kagboro Chiefdom:		
	Ngiehun, Gbuallay and Moyimbo and the entire Bagruwa and Timdale		
095	Chiefdoms. It has a population of 40,427 .		
	This Constituency consists of the following Chiefdoms: Kaiyamba,		
096	Kongbora and Fakunya. It has population of 63,723		
	This Constituency consists of the following Chiefdoms: Upper		
097	Banta, Lower Banta and Dasse. It has a population of 61,047		
	The Constituency comprises the following Chiefdoms: Kori, Kowa		
098	and Kamajei. It has a population of 50,431 people.		

Moyamba District

CONST_NO	CHIEFDOM	SECTION	EAs	TOTAL
93	RIBBI	All		33,165
	BUMPEH	Motobon, Beletin, Kasipoto, Saiama, Mokebbie		10,455
		TOTAL		43,620
	KAGBORO	Less Gbuallay, Mayibo and Ngiehun.		32,350
94	BUMPEH	Less Motobon, Beletin, Kasipoto, Mokebbie		26,990
		TOTAL		59,340
	Bagruwa	All		27623
95	KAGBORO	Gbuallay, Mayibo and Ngiehun.		2512
55	Timdale	All		10292
		TOTAL		40,427
	Fakunya	All		27646
00	Kaiyamba	All		25749
96	Kongbora	All		10328
		TOTAL		63,723
	Dasse	All		13217
07	Lower Banta	All		37317
97	Upper Banta	All		10513
		TOTAL		61,047
98				
	Kamajei	All		10165
	Kori	All		30514
	Kowa	All		9752
		TOTAL		50,431
District Tota	al			318,588



Pujehun District Constituencies

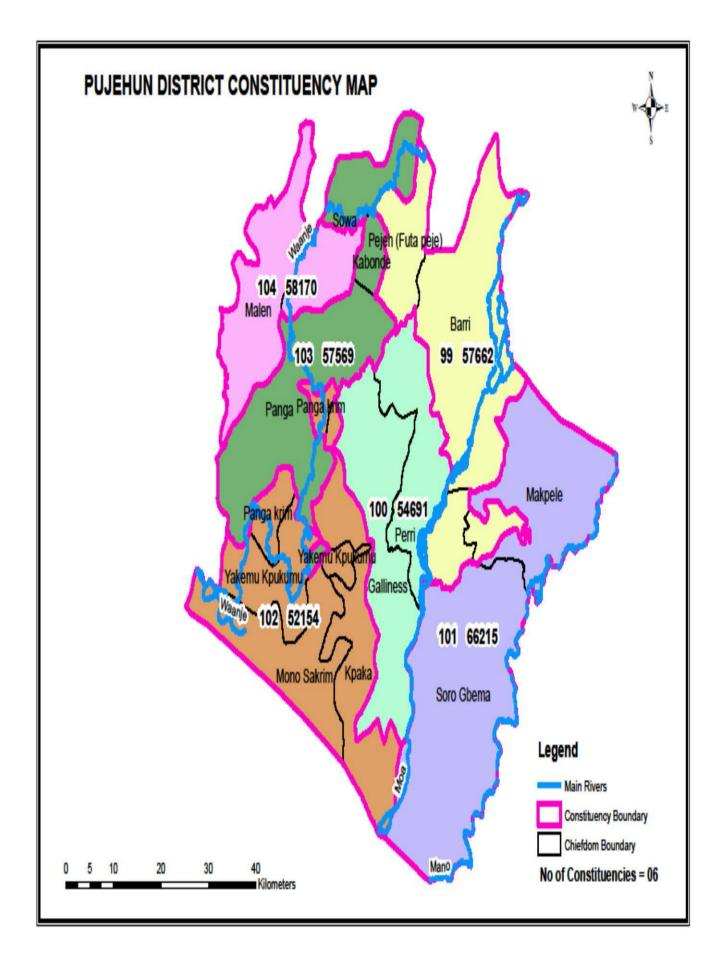
For the purpose of electing Ordinary Members of Parliament, Pujehun District, is hereby divided into Six (6) constituencies as described in the schedule.

CONSTITUENCY	DESCRIPTION
	This Constituency consists of the entire Barri and Futa Pejeh
099	Chiefdoms, Seitua Section in Makpele Chiefdom and Zombo
	Section in Soro Gbema Chiefdom. It has a population of 57,662
	This Constituency consists of the entire Galliness and Perri
100	Chiefdoms. It has a population of 54,691
	This Constituency consists of the entire Soro Gbema Chiefdom with
	the exception of Zombo Section and the entire Makpele Chiefdom
101	with the exception of Seitua Section. It has a population of 66,215
	This Constituency consists of the following Chiefdoms: Kpaka,
102	Yakemu Kpukumu (YKK), Mano Sakrim and Kpanga Krim. It has a
	population of 52,154
	This Constituency consists of the following C hiefdoms: The entire
103	P anga, Kabonde and part of Sowa Chiefdom with the following
	Sections: Saba 1 and Saba 2. It has a population of 57,569
	This Constituency consists of the entire Malen Chiefdom and part of
	Sowa Chiefdom with the following Sections; Kangabai and Upper
104	Geoma. It has a population of 58,170

Pujehun District

Const No	District	Section	EAs	TOTAL
	Barri			36,905
	Pejeh (Futa peje)			13,600
99	Makpele	Seitua		3,964
	Soro Gbema	Zombo		3,193
	TOTAL			57,662
	Galliness			31,381
100	Perri			23,310
	TOTAL			54,691
		Kiazombo		2,582
		Kemokai		7,579
		Kengo		3,039
		Mano - River		3,140
	Soro Gbema Makpele	Massaquoi I		3,222
		Massaquoi II		6,771
101		Moiwebu		2,915
		Zoker I		8,994
		Zoker II		857
		Kengo		2,073
		Samagbe		10,044
		Selimeh		14,999
	TOTAL			66,215
	Крака	All		16,468
	Mono Sakrim	All		12,893
102	Panga krim	All		8,969
	Yakemu Kpukumu	All		13,824
	TOTAL			52,154
	Kabonde	All		3,569
103	Panga	All		45,771
103	Sowa	Sabba I		5,939
		Sabba II		2,290

	TOTAL		57,569
	Sowa	Kangabai	3,945
		Upper Geoma	4,962
104	Malen		49,263
	TOTAL		58,170
District Total			346,461



WESTERN REGION

Western Rural Constituency

For the purpose of electing Ordinary Members of Parliament, Western Rural District, is hereby divided into Eight (8) constituencies as described in the schedule.

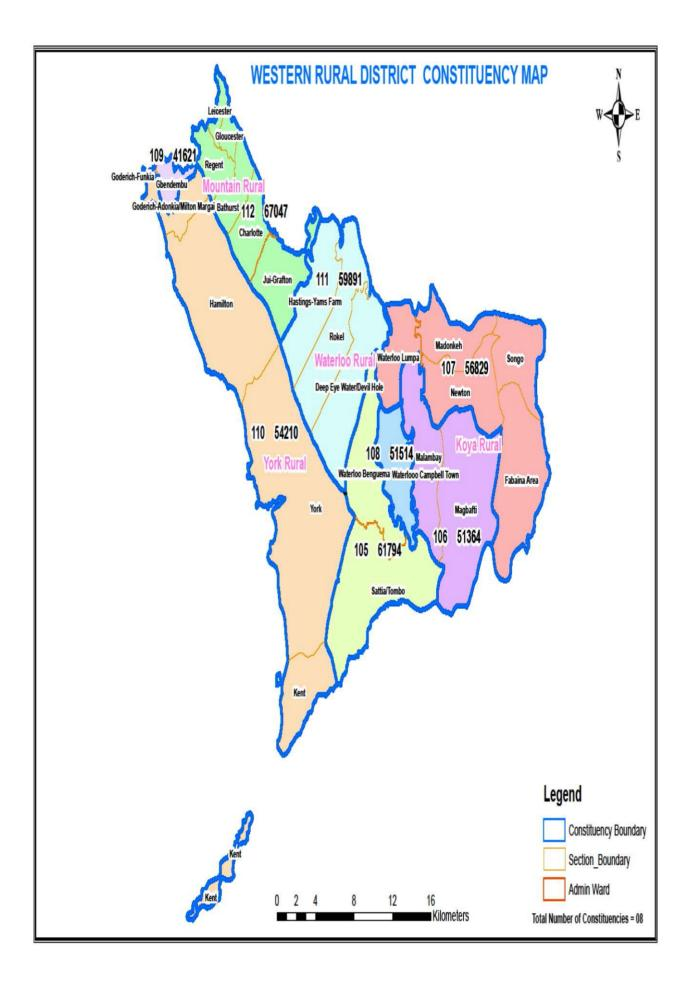
CONSTITUENCY	DESCRIPTION	
105	This Constituency consists of the following Areas: Waterloo, Benguema and Sattia/ Tombo. It has a population of 61,794	
106	This Constituency consists of the following Areas: Malambay and Magbafti. It has a population of 51,364	
107	This Constituency consists of the following Areas: Waterloo-Lumpa, Madonkeh, Newton, Songo and Fabaina. It has a population of 56 ,829	
108	This Constituency consists of Waterloo-Campbell Town Area. It has a population of 51 , 514	
109	This Constituency consists of the following Areas: Goderich-Funkia, Gbendembu, parts of Goderich–Adonkia/Milton Margai. It has a population of 41,621	
110	This Constituency consists of the following Areas: part of Goderich– Adonkia/Milton Margai and the entire Hamilton, Lakka, Ogoo Farm, York and Kent villages. It has a population of 54,210	
111	This Constituency consists of the following Areas: Deep Eye Water/Devil Hole, Hasting-Yams Farm and Rokel village. It has a population of 59,891	
112	This Constituency consists of the following: Jui-Grafton Area, Charlotte, Bathurst, Regent, Gloucester and Leicester villages. It has a population of 67,047	

Western Region

Western Rural District

Const No.	Chiefdom	Section	Enumeration Area	Population
	Waterloo	Waterloo Benguema	1-16	28,044
	Rural	Waterloo Benguema	17-43	
		Sattia Tombo	1-4	33,750
405	York Rural	Sattia Tombo	5-22,26-31,43	
105		Sattia Tombo	23-25,32-42,44-48	
		CONSTITUENCY TOTA	NL	61,794
		Malambay	1-27,31-34	44,638
		Malambay	28-30,35-55	1
106	Koya Rural	Malambay	56-70	1
100		Magbafti	1-12	6,726
		CONSTITUENCY TOTA	L	51,364
		Fabaina	1-5	2,434
		Newton	1,2,9,10-22,3-8	11,854
	Koya Rural	Songo	1-3	2,501
		Madonkeh	1-3	2,270
	Waterlo	Waterloo Lumpa	1-14,25-26	37,770
107	o Rural	Waterloo Lumpa	22-24,27-30,40-49,61-	
		Waterloo Lumpa	15-21,31-39,50-60,66-	1
		CONSTITUENCY TOTAL		
108		Waterloo Campbell Town	6-20,29-42	51,514
	Waterlo	Waterloo Campbell Town	1-5,21-28,43-44,46-50	
	o Rural	Waterloo Campbell Town	45,51-78	
100	CONSTITUENCY TOTAL			51,514
		Gbendembu	1-7,11-17	28,236
		Goderich Adonkia/ Milton		1,180
100	York Rural	Margai	1-2	
109		Goderich Funkia	1-24	12,205
		Gbendembu	8-10,18-47	20,279
		CONSTITUENCY TOTA	NL .	41,621
		Kent	1-9	5,945
		York	1-9	5,912
110		Hamilton	13-17	15,888
	York Rural	Hamilton	1-12	1
		Goderich Adonkia/ Milton		26,465
		, Margai	41-55	,
		Goderich Adonkia/ Milton		-
		Margai	3-40	
		CONSTITUENCY TOTA		54,210

Const No.	Chiefdom	Section	Enumeration Area	Population
		Hastings Yams-Farm	1-19,31, 20-30	22,970
111	Waterlo	Deep Eye Water / Devil		21,095
	o Rural	Hole	1,9-18, 2-8, 19-41	
		Rokel	1-12, 13-26	15,826
		CONSTITUENCY TOTA	L	59,891
	Mountai	Gloucester	1-6	3,673
	n Rural	Leicester	1-11	6,454
440		Regent	1-5,10-17,30, 6-9,18-	18,686
112			29,31-34	
	Mountai	Barthurst	1	533
	n Rural	Charlotte	1-3	1,142
	Waterlo	Jui-Grafton	7,8, 6-10,16-22,29-32,	36,559
	o Rural		1-5,11-15,23-28	
		CONSTITUENCY TOTA	L	67,047
	District Total			444,270



Western Urban Constituency

For the purpose of electing Ordinary Members of Parliament, Western Urban District, is hereby divided into Twenty (20) constituencies as described in the schedule.

CONSTITUENCY	DESCRIPTION		
113	This Constituency consists of three areas: Allen Town 2, Allen Town 1 and part of Calaba Town (Mayenkineh Area). It has a population of 66,490		
114	This Constituency consists of the following Areas: Pamuronko, Old wharf, Botton Oku, Tassor Island, Robis and part of Calaba Town. It has a population of 63,703		
115	This Constituency consists of the following Areas: Industrial Estate and Congo Water 2. It has a population of 48,811		
116	This Constituency consists of the entire Congo Water 1, Rokupa and Portee. It has a population of 54,326		
117	This Constituency consists of the following Areas: Kuntolor, Thunder Hill and Jalloh Terrace. It has a population of 51,266		
118	This Constituency consists of the following Areas: Grass Field, part of Kissy Bye Pass Terminal, Lowcost and Kissy Mess Mess. It has a population of 53,670		
119	This Constituency consists of the following Areas: Shell, Kissy Mental home, part of Kissy Bye Pass Terminal and Kissy Bye Pass Dock Yard. It has a population of 60,941		
120	This Constituency consists of the following Areas: Mamba Ridge Mamba Ridge 1 and Kissy Brook 2. It has a population of 49,365 .		
121	This Constituency consists of the following Areas: Cline Town, Ashobi Corner, Kissy Brook 1 and Quarry. It has a population of 47,028		
122	This Constituency consists of the following Areas: Fourah Bay, Kossol Town and Magazine. It has a population of 60,510		
123	This Constituency consists of entire Ginger Hall and Foulah Town. It has a population of 43,236		
124	This Constituency consists of the following Areas: Susan's Bay, Mountain Regent, Tower Hill, Albert Academy and Sorie Town. It has a population of 62,499		
125	This Constituency consists of: Sanders Brook, some parts of Kroo Town, Kingtom, Connaught Hospital, and some parts of Ascension Town. It has a population of 53,906		
126	This Constituency consists of: some parts of Ascension Town, Brookfield Brookfields Red–Pump, some part of Kroo Town Area, Brookfields- Cong Market. It has a population of 48,427		

127	This Constituency consists of: Sumaila Town, George Brook and New England Hennesson Street. It has a population of 49,784
128	This Constituency consists of: New England/Hill Cut, Hill Station and Wilberforce village. It has a population of 52,394
129	This Constituency consists of the following Areas: Congo Town and Tengbeh Town. It has a population of 40,735
130	This Constituency consists of the following Areas: Murray Town, Cockle Bay/Collegiate, and some parts of Cockerill/Aberdeen. It has a population of 42,829
131	This Constituency consists of Pipeline/Wilkinson Road, some parts of Cockerill/Aberdeen, some parts of Lumley and Aberdeen. It has a total population of 40,743 people.
132	This Constituency consists of the following Areas: some parts of Lumley, Malama/Kamayama, and Juba /Kaningo. It has a population of 65,301

Western Urban District

Ward No	Section	Enumeration Area (EA)	Total
	Constit	uency 113	
399	Allen Town 2		26,657
	TOTAL		26,657
400	Allen Town 1		15,658
	Part Mayenkineh	16,18,44	2,109
	TOTAL		17,767
401		(Less 16,18,44) (Less	
	Mayenkineh	27-35,38,39)	22,066
	TOTAL		22,066
	CONSTITUENCY TOTA	L	66,490
	CONSTITUE	NCY 114	
Ward No	Section	Enumeration Area (EA)	Total
	Part Mayenkineh	27-35,38,39	5,784
402	Parmuronko		14,975
	TOTAL		20,759
	Old Wharf		10,646
403	Bottom Oku		8,576
405	Tasso Island		2,826
	TOTAL		22,048
404	Robis		20,896
-0-	TOTAL		20,896
CONSTITUENCY TOTAL			63,703
	CONSTITUE	NCY 115	
Ward No	Sections/EAS	Enumeration Area (EA)	Total
405	Industrial Estate		24,664
405	TOTAL		24,664
400	Congo Water 2		24,147
406	TOTAL		24,147
	CONSTITUENCY TOTAL		
CONSTITUENCY TOTAL 48,811 CONSTITUENCY 116			
Ward No	Section	Enumeration Area (EA)	Total
407	Congo Water 1		19,824
407	TOTAL		19,824
408	Rokupa	1-24, 28-32	17,376
	TOTAL		17,376

409	Portee		15,713
	Part Rokupa	25,26,27	1,413
	TOTAL		17,126
	CONSTITUENCY TOT	AL	54,326
	CONSTITU	ENCY 117	
Ward No	Section	Enumeration Area (EA)	Total
	Kuntolor		15,596
	Part Jalloh Terrace	7,12,13	1,516
410	TOTAL		17,112
	Thunder Hill		13,350
	Part Jalloh Terrace	35-38	3,849
411	TOTAL		17,199
	Jalloh Terrace	1-6, 8-11 and 14-34	16,955
	TOTAL		16,955
	CONSTITUENCY TOT	AL	51,266
	CONSTITU	ENCY 118	·
Ward No	Section	Enumeration Area (EA)	Total
	Grass Field		18,486
413	Kissy Bye Pass Terminal	EA7-20	8,801
	TOTAL		27,287
	Lowcost		6,583
	Kissy Mess Mess		19,800
414	TOTAL		26,383
	CONSTITUENCY TOT	AL	53,670
	CONSTITU	ENCY 119	·
Ward No	Section	Enumeration Area (EA)	Total
	Kissy Bye Pass Terminal	EA1-6	4,859
415	Kissy Bye Pass Dock Yard	6-16,24-30	12,050
	TOTAL		16,909
	Shell		19,220
416	Kissy mental		8,268
	TOTAL		27,488
	Kissy Bye Pass Dock	1-5, 17-23, 31-43	16,544
417	Total		16,544
CONSTITUENCY TOTAL			60,941
CONSTITUENCY 120			
Ward No	Section	Enumeration Area (EA)	Total
	Mamba Ridge II		14,497
418	Mamba Ridge I	EA2-18	10,362
	TOTAL		24,859

419	Kissy Brook II		13,336
	Mamba Ridge I	1, 19-34	11,170
	TOTAL		24,506
	CONSTITUENCY TOTAL	-	49,365
	CONSTITUEN	ICY 121	
Ward No	Section	Enumeration Area (EA)	Total
	Cline Town		16,078
420	Ashobi Corner	1	776
420	Kissy Brook I	1-6	3,325
	TOTAL		20,179
	Quarry		10,943
421	Ashobi Corner	2-30	12,274
421	Kissy Brook I	7-13	3,632
	TOTAL		26,849
	CONSTITUENCY TOTAL		47,028
	CONSTITUEN	ICY 122	
Ward No	Section	Enumeration Area (EA)	Total
422	Fourah Bay		21,669
422	TOTAL		21,669
	Kossoh Town	1-10, 12-27, 29, 32-39	19,663
423	TOTAL		19,663
	Magazine		15,344
424	Kossoh Town	11,28,30,31,40-43	3,834
	TOTAL		19,178
	CONSTITUENCY TOTAL		60,510
	CONSTITUEN		
Ward No	Section	Enumeration Area (EA)	Total
495	Ginger Hall		21,173
425	TOTAL		21,173
	Foulah Town		22,063
426	TOTAL		22,063
	CONSTITUENCY TOTAL		43,236
	CONSTITUEN		
Ward No	Section	Enumeration Area (EA)	Total
	Susans Bay		14,872
427	Mountain Regent	EA1-8	5,697
	TOTAL		20,569
	Tower Hill		7,372
428	Mountain Regent	9-37	12,220
	TOTAL		19,592

	Sorie Town		17,116		
	TOTAL		22,338		
	CONSTITUENCY TOT	AL	62,499		
	CONSTITU	ENCY 125			
Ward No	Section	Enumeration Area (EA)	Total		
	Sanders Brook		13,179		
430	Kroo Town	1-24, 33, 38-45	14,068		
	TOTAL		27,247		
	Kingtom		15,473		
431	Connaught Hospital		8,234		
451	Ascension Town	EAs 1-5	2,952		
	TOTAL		26,659		
	CONSTITUENCY TOT	AL	53,906		
CONSTITUENCY 126					
Ward No	Section	Enumeration Area (EA)	Total		
	Ascention Town	6-22	7,017		
	Brookfields		9,366		
432	Brookfields Red-Pump	EAs 1-5	1,620		
	Kroo Town	EAs 25-32, 34-37	5,105		
	TOTAL		23,108		
	Brookfields Congo Town		16,412		
433	Brookfields Red-Pump	6-24	8,907		
	TOTAL		25,319		
CONSTITUENCY TOTAL			48,427		
	CONSTITU	ENCY 127			
Ward No	Section	Enumeration Area (EA)	Total		
	Sumaila Town		12,424		
434		EAs 1,3,6-15, 27-34, 46-51,			
	George Brook	67,68	12,726		
	TOTAL		25,150		
	New England Hennesson		9,611		
435		2, 4-5, 16-26, 35-45, 52-66			
435	George Brook	and 69	15,023		
	TOTAL		24,634		
	CONSTITUENCY TOT		49,784		
	CONSTITUENCY 128				
Ward No	Section	Enumeration Area (EA)	Total		
	New England/Hill Cut	2.42.46.22.425	12,691		
436	Hill Station	3-12, 16-33 and 35	13,118		
	TOTAL		25,809		
437	Wilberforce		23,933		

	Hill Station	1,2,13,14,15,34	2,652
	TOTAL		26,585
	CONSTITUENCY TO	TAL	52,394
		JENCY 129	
Ward No	Section	Enumeration Area (EA)	Total
438	Congo Town		19,479
	TOTAL		19,479
439	Tengbeh Town		21,256
-35	TOTAL		21,256
	CONSTITUENCY TO	TAL	40,735
	CONSTITU	JENCY 130	
Ward No	Section	Enumeration Area (EA)	Total
440	Murray Town		18,784
UTT	TOTAL		18,784
	Cockle Bay/Collegiate		21,359
441	Cockerill / Aberdeen	1-5	2,686
	TOTAL		24,045
	CONSTITUENCY TO	TAL	42,829
	CONSTITU	JENCY 131	
Ward No	Section	Enumeration Area (EA)	Total
	Pipeline / Wilkinson Road		12,754
442	Cockerill / Aberdeen	6,7-21	6,351
442	Lumley	56-60	2,832
	TOTAL		21,937
440	Aberdeen		18,806
443	TOTAL		18,806
	CONSTITUENCY TO	TAL	40,743
	CONSTITU	JENCY 132	
			Population
Ward No	Section	Enumeration Area (EA)	Total
444	Lumley	1-35, 37-38, and 48-55	21,395
	TOTAL		21,395
445	Malama / Kamayama		15,406
	Lumley	36, 39 -47	4,927
	TOTAL		20,333
446	Juba / Kaningo		23,573
7 77	TOTAL		23,573
	CONSTITUENCY TOTAL		65,301
District Total			1,055,964

